

Prepared: August 2013

Table of contents

1 Executive Summary	3
2 Introduction	4
2.1 Council's Bushland Reserves	4
2.2 Why are Council's bushland reserves significant?	5
2.3 Environmental Works Unit	7
3 Legislative Drivers & Council Plans	9
4 Bushland Reserves Planning Process	
5 Reserve Prioritisation	
5.1 Prioritisation of Bushland Reserves	
5.1.1 Landscape Scale Desktop Assessment	12
5.1.2 Grouping of Reserves	
5.2 Establishing Level of service	
6 Conservation Management Planning	15
6.1 Desktop Assessment	
6.2 Field Assessment	
6.2.1 Vegetation Quality Assessment	
6.2.2 Identifying Management Zones	
7 Works Planning & Works Implementation	
7.1 Works Planning7.2 Works Implementation	
8 Monitoring and Review	
8.1 Review of Regional Prioritisation8.2 Review of Conservation Management Plans	
8.3 Annual Works Review	
8.4 Contractor Reporting Procedure	
8.5 Photo-point Monitoring	
9 References	
Appendix A - Map of Council's Bushland and Wetland Reserves	
Appendix B – Bushland Reserves Table	
Appendix C – Reserves Priority Setting Tool	
Appendix D - Map of Council's Bushland and Wetland Reserves by Pri	
Appendix E – Reserves by Priority	
Appendix F – Friends Groups in Nillumbik	



1 Executive Summary

Nillumbik Shire Council is responsible for the management of 99 bushland and wetland reserves covering an area of 495 hectares. The primary purpose of these reserves is for the conservation of natural values; however they are also important from a social, recreational, cultural and historical perspective. These reserves are home to an array of native plants and animals, and often provide the last remaining refuges for threatened and endangered species in a fragmented landscape.

The significance of these reserves is under constant threat from a range of processes such as weed invasion, predation by and competition with pest animals, pressure from residential development, altered fire regimes and habitat destruction.

On an annual basis Council develops works programs for a number of these reserves including activities such as weed control, revegetation, fire prevention, trail maintenance, fencing and pest animal management to protect and enhance their biodiversity and community values.

Historically these annual works programs have been developed in response to a range of factors such as community expectations and pressures, management of threatened species, presence of threatening processes or the presence of an active Friends Group.

However with limited budget and resources, a more strategic and consistent process is required to ensure that Council's bushland and wetland reserves are managed for their long-term sustainability, on-ground actions are prioritised and that Council's resources are used efficiently and effectively.

These guidelines will assist Council to holistically plan management actions by ensuring that reserves are prioritised for management according to their biodiversity, social and cultural values, the threats that may impact upon them and that Council's finite resources are used to achieve best long-term outcomes.

These guidelines also establish a level of service for the management of these reserves, as well as providing a uniform methodology for Council officers to plan and implement onground conservation programs.



Figure 1: Gawa Reserve, Kangaroo Ground



2 Introduction

2.1 Council's Bushland Reserves

Nillumbik Shire Council is responsible for the management of 99 environmentally significant or bushland and wetland reserves covering an area of 495 hectares (Appendices A & B). Council's bushland and wetland reserves are located on both Council freehold land and Crown Land Reserves where Council is the Committee of Management.

These reserves cover a diverse range of habitats from degraded urban blocks to remnant bushland across Nillumbik's peri-urban landscape. Many of these bushland and wetland reserves are also connected with areas of open space such as ovals or recreational trails. Council also provides on-going support for 21 Friends Groups working throughout the Shire on Council-managed reserves (Appendix F).

Nillumbik's bushland reserves are all located within the Highlands Southern Fall (HSF) Bioregion. The HSF bioregion occurs through the foothills along the southern edges of the Great Dividing Range from Melbourne to East Gippsland and much of it is undeveloped areas of public land. This means that the Shire of Nillumbik is a developed area in a relatively undeveloped bioregion.

The local topography and soils of Nillumbik support indigenous vegetation that is predominantly of a forest type. The forests on the hills are typically drier and dominated by Box and Stringybark trees with an open, grassy understory. In the north of the Shire where altitude increases, vegetation is generally taller and denser. Therefore, a continuum exists from south to north, roughly consistent with rainfall and altitude where the vegetation changes from drier, grassy open forest towards taller denser forest with increased shrub and canopy vegetation.

Forests on the floodplains are dominated by Manna Gums and thicker riparian forest with more understorey trees and shrubs. Throughout many parts of the Shire such as Eltham, Diamond Creek and Greensborough, much of the original vegetation has been cleared leaving reserves and roadsides with many of the last remnants of the original vegetation of the area. However, in more rural parts of the Shire, bushland reserves often form habitat corridors when adjoining remnant vegetation on privately owned land or other publically owned land.

The Ecological Vegetation Classes (EVCs) most commonly found in Council's bushland and wetland reserves within the Shire are approximately consistent with those EVCs most commonly occurring in the Shire including, from most to least common:

- Grassy Dry Forest
- Valley Grassy Forest
- Herb-rich Foothill Forest
- Heathy Dry Forest
- Riparian Forest
- Box-Ironbark Forest





Bushland often refers to land *which has vegetation that is either a remnant of the natural vegetation on the land or, if altered, is still representative of the structure and floristics of the native vegetation (*Manningham 2012*)*. Bushland reserves can have areas of native vegetation, vegetated or open wetlands or waterways (rivers, streams, and creeks), rock outcrops, bare ground (generally sand or mud).

The majority of Council's bushland reserves are smaller than 5 ha (Figure 2). The largest of Council's bushland reserves is Bunjil Reserve in the Panton Hill Bushland Reserves System which covers an area of 67ha. The smallest of Council's bushland reserves is Danita Drive Reserve which covers an area of 0.1ha.

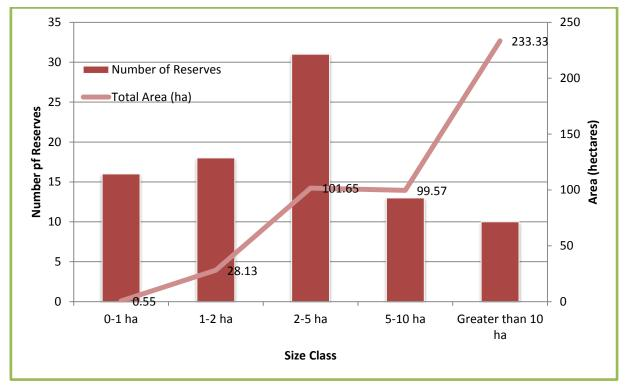


Figure 2: Number and Area of Council's Bushland Reserves by Size Class

Particularly within the more urban areas of the Shire, Council's bushland reserves are located within fragmented landscapes, and many reserves are surrounded by urban and peri-urban development. This often increases their conservation importance, as many reserves are the last remaining refuge for rare, threatened or endangered species.

In some cases the reserves are grouped together for management purposes based on their geography, proximity or values. This is the case for reserves such as the Panton Hill Bushland Reserves or the Eltham Copper Butterfly Reserves, This approach simplifies the need to develop multiple management plans and can often streamline the delivery of onground works programs.

2.2 Why are Council's bushland reserves significant?

The primary value of Council's bushland reserves is for the conservation of natural values in a peri-urban setting. Many of Council's bushland reserves support threatened or endangered vegetation communities, as well as providing habitat for rare or threatened





species. These reserves are home to a number of threatened species at a national, state and local level such as the Eltham Copper Butterfly (*Paralucia pyrodiscus lucida*), Brushtailed Phascogale (*Phascogale tapoatafa*), Rosella Spider Orchid (*Caladenia rosella*) and Clover Glycine (*Glycine latrobeana*).

Many of Council's bushland reserve also support low-impact recreation and have high community values, with many reserves being cared for by active Friends Groups. The reserves also have aesthetic and scientific/educational value, as well as both European and Indigenous cultural heritage values.

Council's bushland reserves are significant because they:

- Have important natural values including conservation of biodiversity.
- Provide important habitat for native plants and animals.
- Contribute to corridors for the movement of migratory and nomadic animals, particularly birds and arboreal mammals.
- Support some of the last remaining populations of threatened species such as the Eltham Copper Butterfly or Clover Glycine.
- Provide protection and security for native vegetation from development.
- Provide a 'green space' in the built environment, contributing to the landscape quality and scenic amenity of peri-urban areas as well as providing mental health benefits.
- Contain waterways and water bodies which support aquatic biodiversity and which also contribute to improved water quality.



Figure 3: Eltham Copper Butterfly

- Enable residents to undertake recreational pursuits in a bushland setting.
- Provide context and protection for Aboriginal and European cultural heritage sites.
- Are important for scientific studies, providing a record of the original landscape and vegetation and the changes wrought by development.
- Are an important educational resource, often the first point of contact with nature for many residents and providing nearby schools and other educational institutions with natural areas which can be visited and studied.
- Provide a range of other ecosystem functions and services, including carbon cycling and the trapping of nutrients.
- Provide opportunities for the community through environmental groups such as Friends Groups to actively work together on a common interest.



Page 6



Environmental Works Team 2.3

The management and maintenance of Council's bushland reserves and wetlands is undertaken by Council's Environmental Works (EW) Team. As managers of bushland, wetland and conservation reserves, the EWT is responsible for conserving and enhancing the values of this land for future generations. To achieve this, EW undertakes the roles of both land manager and planner to ensure these significant areas are protected. EW works in partnership with a variety of other internal teams such as Environmental Planning and Open Space Maintenance, as well as external agencies such as Melbourne Water and the Department of Environment and Primary Industries, and community group and residents.

The vision for Council's Environmental Works Team is:

Council's bushland reserves, wetlands and significant roadsides play an important role in landscape scale ecosystem connectivity and resilience, and provide a focus for the community to take action and protect biodiversity.

To achieve this vision EW has established a Strategic Plan 2012 - 2016 which outlines the units Goals and Objectives of the unit. Figure 4 below outlines the planning framework for the EW.



Figure 4 : Environmental Works Planning Framework

EW develops yearly works plans for a number of the bushland reserves. Historically, yearly works plans have been developed in response to a number of factors including:

- Community expectations and pressures
- Presence of rare or threatened species or communities •



Page 7

- Presence of threatening processes
- Conservation value of the reserve
- Presence of an active Friends Group
- · On-going historic management of the reserves
- Development of a Conservation Management Plan

These works plans are then awarded to contractors on the EW Contractor Panel for implementation through a tender process consistent with Nillumbik's Procurement Policy. Officers from the EW then monitor the progress/success of the implementation of the works plans through quarterly site visits and meetings with the responsible contractor.

Whilst the EWU aims to be proactive in the development of yearly works plans, adhoc works are often still required often in response to community requests, climatic events or new and emerging threats, and these are managed through general works specifications which are then passed onto contractors to implement.



Figure 5: Pea Flower



3 Legislative Drivers & Council Plans

EW manages Council's Bushland Reserves in response to a number of legislative and local policy drivers.

Lev	el	Legislation	Significance to Bushland Reserve Management				
	National	Environmental Protection and Biodiversity Conservation Act 1999	The EPBC Act is the Federal Government's central piece of environmental legislation. It provides a legal framework to protect and manage nationally and internationally important flora, fauna, ecological communities and heritage places. The EPBC Act applies to reserves where proposed modifications or projects may have a significant impact on matters of national environmental significance.				
		Catchment and Land Protection Act 1994	The Catchment and Land Protection Act 1994 (CaLP Act) provides a framework for the integrated management and protection of catchments. It encourages all landowners of either private and public land to take all reasonable steps to avoid causing or contributing to land degradation.				
		Flora and Fauna Guarantee Act 1988	The Flora and Fauna Guarantee Act 1988 (FFG Act) was legislated to ensure the continued survival of all Victorian species of flora and fauna and all Victorian communities of plants and animals. The Act builds on broader national and international policy, including the principles of biodiversity conservation.A number of threatened species of flora and fauna, and communities listed under the FFG Act occur with Council's reserves, these include but are not limited to:• Eltham Copper ButterflyParalucia pyrodiscus lucida• Brush-tailed PhascogalePhascogale tapoatafa• Powerful OwlNinox strenua• Rosella Spider OrchidCaladenia rosella• Matted Flax-lilyDianella amoena• Clover GlycineGlycine latrobeana				
		Country Fire Authority Act	Section 43 of the <i>Country Fire Authority Act 1958</i> requires public authorities, councils and VicRoads to take all practicable steps to prevent and minimise fires or the spread of fires on land or roads under their control or management.				
	State	The Permitted clearing of native vegetation – Biodiversity assessment guidelines 2013	The Permitted clearing of native vegetation – Biodiversity assessment guidelines outline how impacts on Victoria's biodiversity are assessed when an application to remove native vegetation is lodged. The guidelines are an incorporated document in all Victorian planning schemes. The guidelines are applied alongside other requirements of the planning scheme when an application for a permit to remove native vegetation is considered by the responsible authority.				
		Draft Port Phillip and Westernport Regional Catchment Management Strategy 2013	The purpose of the draft RCS is to protect the environmental assets that are the cornerstones of healthy and resilient ecosystems in the Port Phillip and Western Port region - native vegetation, native animals, waterways and wetlands, the hinterland, coasts and marine waters;				
	кедіопаі	Port Phillip & Westernport Native Vegetation Plan 2006	The PPW Native Vegetation Plan aims to establish a coordinated and strategic approach to managing the region's native vegetation, consistent with the Native Vegetation Framework. It seeks to establish regional priorities and targets for retaining, protecting, enhancing and restoring native vegetation, but also seeks to provide direction to authorities who consider permit applications to clear native vegetation.				
	Local	Council Plan 2013 - 2017	 The Council Plan provides the strategic direction for the management of all Council related activities. A number of strategies within the Council Plan relate to the conservation and management of bushland and wetland reserves, these include: We will work to protect the Shire's biodiversity and ensure that ecosystems are 				



vel	Legislation	Significance to Bushland Reserve Management
		 healthy, resilient, productive and connected across the landscape We will provide leadership and opportunities for our community to participate in the conservation of natural resources through best practice land management We will responsibly manage our conservation reserves and open spaces with an emphasis on fire prevention and weed eradication
	Biodiversity Strategy 2012	Council's Biodiversity Strategy provides the strategic direction for biodiversity management across Nillumbik to inform programs, standards and targets for the Shire. It seeks to develop a coordinated approach to ensure that ecosystems are healthy, resilient, productive and connected across the landscape for future generations. The Strategy identifies threats to ecosystem functions and opportunities to enhance and protect these functions.
	Roadside Management Plan 2012	Council's Roadside Management Plan is aimed at focusing roadside management activities on the major impacts and management issues of roadsides within the current legislative and policy context and with the assistance of community sector comment. It seeks to balance the sometimes competing interests on roadsides between human safety, fire risk, management of remnant native vegetation located on roadsides and ensuring a safe and efficient transport network and utility corridor
	Environmental Education Strategy 2012	This Environmental Education Strategy provides a coordinated approach to the delivery of environmental education programs across different sections of Council, including identification of responsibilities for the delivery and management of those programs.
	Recreational Trails Strategy 2011	The Recreational Trails Strategy guides the planning and decision making in the provision of recreation trails. It outlines Council's key priorities for the expansion of the trail network and proposed actions to achieve these objectives over the next 10 years.
	Nillumbik's Rabbit Action Plan 2009	The overarching vision established by this plan is to achieve effective rabbit control in Nillumbik in order to protect areas of high biodiversity, productive agricultural land and community facilities under threat of damage by rabbits.
	Nillumbik's Weed Action Plan 2008	Weed Action Plan aims to provide a clear framework for understanding and addressing weed issues throughout the Shire, as well as identifying priorities for action.
	Green Wedge Management Plan 2010	The Nillumbik Green Wedge Management Plan contains a long term vision for the green wedge and a range of existing and new initiatives that work towards delivering that vision.
	Municipal Fire Management Plan 2013	The purpose of the Nillumbik Municipal Fire Management Plan is to address potential fire threats on both public and private land across the prevention, preparedness, response and recovery spectrum
	Open Space Strategy 2005	The Open Space Strategy defines Council's vision and strategic direction for the development and management of open space. Through its recommendations, the Strategy aims to coordinate actions arising from State, regional and local policies that impact on Council's open space.
	Environmental Works Team Strategic Plan	The Environmental Works Team Strategic Plan translates strategies from the Council Plan 2013-2017 into on-ground actions and projects to protect and enhance Council's bushland and wetland reserves.





4 Bushland Reserves Planning Process

To plan and prioritise the delivery of on-ground works, the EW follows the process below. The process prioritises the reserves at a landscape scale, establish a level of service for each reserve based on their prioritisation, develop a Conservation Management Plan (CMP), implement works as defined by the CMP and monitor/review the success of the implementation.

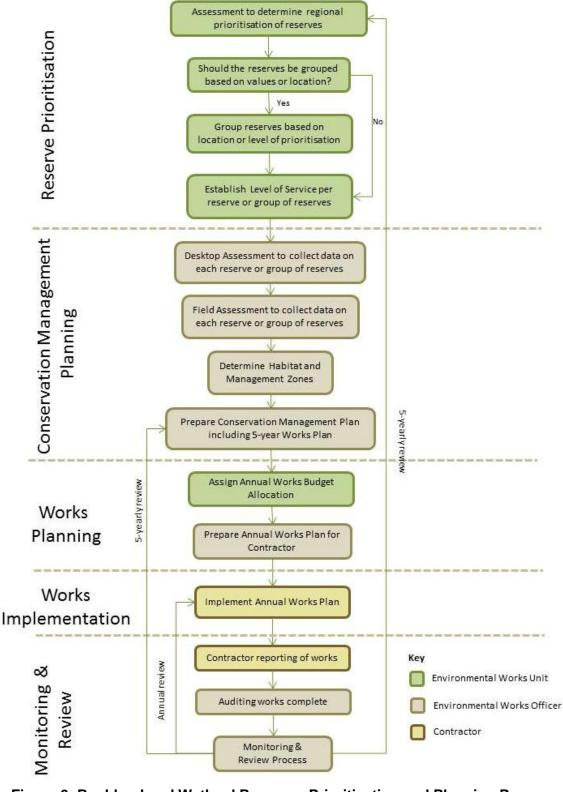


Figure 6: Bushland and Wetland Reserves Prioritisation and Planning Process



Reserve Prioritisation 5

5.1 Prioritisation of Bushland Reserves

To ensure the most efficient and effective allocation of resources to protect Council's bushland and wetland reserves, Council prioritises these reserves at a landscape scale. The aim of this prioritisation is to assist Council in strategically planning the management of these reserves that reflects the biodiversity, social and cultural values of each reserve.

By prioritising local reserves for management actions, the following is achieved:

- Bushland reserves are managed strategically for their long term sustainability;
- Actions are focused in areas that have the greatest biodiversity and community values and the best long-term chance of retaining high conservation values:
- Funding requests are justifiable on the basis of sound biodiversity conservation principles;
- Resources are used efficiently and effectively; and
- Relevant bushland management factors are considered and integrated into management action planning according to best practice natural area management principles.

5.1.1 Landscape Scale Desktop Assessment

The method of prioritisation outlined within these guidelines prioritises Council's bushland and wetland reserves according to their ecological and community values at a landscape scale. A number of landscape and local level factors are used to prioritise Council's bushland reserves. These factors are outlined in further detail in Appendix C but include:

- Is the site classified as Biosite and at what level? •
- Does the site provide habitat for nationally or state level threated flora or fauna? •
- Does the site contain rare or threatened Ecological Vegetation Classes (EVCs)? •
- What is the overall condition of vegetation at the site?
- Does the site have natural features such as waterways or wetlands? •
- What is the size and shape of the reserve? •
- Does the reserve provide passive or active recreational opportunities? •
- Are there active Friends Groups at the site? •
- Are cultural heritage features both Indigenous and European present at the site? •

This approach to prioritisation of reserves uses a range of mapped and modelled data, imagery, and assumptions to generate a list of priorities.

The scores for each criterion are then weighted based on their relative level of importance (Appendix C). Each reserve receives a score out of possible 68 and is assigned a Conservation Priority.



Page 12

5.1.2 Grouping of Reserves

In many cases reserves can be grouped together to ensure the delivery of consistent level of service. Reserves may be grouped based on a number of factors:

- Presence of significant species i.e. Eltham Copper Butterfly
- Geographic proximity and contribution to a habitat corridor i.e. Panton Hill Bushland Reserves
- Friends Group activity i.e. Friends of Karingal Yalloc

Where reserves are required to be grouped together they may be given the same level of Conservation Priority despite their individual score.

5.2 Establishing Level of service

The landscape scale desktop assessments provides each of Council's bushland and wetland reserves with a weighted Conservation Priority and categorises them into one of five regional Conservation Priorities. By establishing regional priorities, a level of service can then be assigned to a specific reserve.

Table 1 provides a broad description and objectives for the level of service for each level of Conservation Priority. These levels of service are used as the basis for establishing reserve Conservation Management Plans, Works Objectives and actions. Specific objectives may vary from the assigned level of service depending on:

 the biodiversity assets to be protected

- weed's ecology
- ownership of the land

- level of the threat
- extent of the infestation

- accessibility
- feasibility of control

It should be noted that the Levels of Service are established for Council's works programs however active Friends Groups may wish to apply for external funding to increase the



Figure 7: Orchids at Heard Avenue, Plenty



Page 13

Table 1: Description of Council's Level of Service for bushland and wetland reserves

1 dis							
Council Level of service	Conservation Management Plan	Moni	toring and Mapping	Weed Control	Pest Animal Control	Other Threats	Fire Preparation Works
Conserve & Connect	 Develop CMP in 2013 Review 5- yearly 	Two-monthly site inspection	 Set up photopoints and retake photos at least once a year Map all high threat weed 	 Eliminate all high threat weeds new to the reserve if feasible Reduce the cover and 	 Seek collaboration within the local area to achieve integrated pest animal management 	Minimise impacts on specific biodiversity values	Minimise impacts on public safety and assets
Conserve & Enhance	 Develop CMP in 2014 Review 5- yearly 	Quarterly site inspection	 infestations (through the works program) List all other weeds present Monitor and map for changes in presence, cover and extent of new and emerging and high threat weeds at least 	 extent or eliminate high threat weeds within the core areas Prevent the cover and extent of high threat weeds increasing within rehabilitation areas Prevent the high threat weeds within degraded 	 Manage pest animal threats according to regional priorities If feasible, consider rabbit proof fencing to protect specific biodiversity values 	Manage according to regional priorities	Minimise impacts on specific biodiversity values
Conserve & Rehabilitate	 Develop CMP in 2015 Review 5- yearly 	Tri-annual site inspection	 every two years (through the works program) Observe changes in weed presence, cover and extent during site inspections Undertake fauna and flora monitoring 	 areas spreading into higher priority areas Control other weeds as required to limit impacts on biodiversity Manage specific weeds according to regional priorities 			
Monitor & Maintain	 Develop CMP in 2016 Review 5- yearly 	Bi-annual site inspection	 Set up photopoints and retake photos at least every two years List all high threat weeds present Survey for new and emerging weeds at least every two years Observe changes in weed presence, cover and extent during site 	 Eliminate all high threat weeds found within the reserve new to the local area if feasible Minimise impacts on specific biodiversity values Prevent the cover and extent of high threat weeds increasing within rehabilitation and core areas if practical 	Manage pest animal threats according to regional priorities		
Monitor	 Develop CMP in 2017 Review 5- yearly 	Annual site inspection	surveillance visits	 Prevent high threat weeds within degraded areas spreading into higher priority areas Manage specific weeds according to regional priorities 			

¹ Map and monitor to a level practical and useful for the reserve ² It may not be practically possible to eliminate or reduce the extent of some grassy, herbaceous or difficult to control weeds. When this is the case the aim will be to contain these infestations

³ Only undertake planting where the capacity exists to maintain planting sites in the long term

Habitat Enhancements /Revegetation

- Plan and undertake planting or habitat enhancements to restore diversity and structure within priority areas, to buffer and connect priority areas and/or provides habitat for threated species
- Support works undertaken by Friends Groups
- Plan and undertake planting or habitat enhancement in partnership with active Friends Groups
- Focus on planting which contributes to regional priories by increasing habitat connectivity or providing habitat for threatened species

• Limited revegetation or habitat enhancement works

Friends Groups

- Support the efforts of existing Friends Groups.
- Encourage and support the formation of new Friends Groups.
- Develop Friends Group Works Plans in partnership with the group.

- Support the activities of existing Friends Groups.
- Encourage existing Friends Groups to work within priority areas of the reserve
- Develop Friends Group Works Plans in partnership with the group.
- Encourage new Friends Groups to work within higher priority reserves.



Conservation Management Planning 6

All Bushland and Wetland Reserves will have Conservation Management Plans (CMPs) developed for them by 2018 which outline the values, threats and management actions for that reserve based on the given level of service. Each CMP will outline management objectives for a period of five years to assist in long-term planning and holistic reserve management.

It is recommended that for every CMP, the Victorian Habitat Hectares methodology is applied to determine the extent, condition and conservation significance of indigenous vegetation on the site. This methodology involves the assessment of a number of sitebased habitat and landscape components against a pre-determined benchmark relevant to the vegetation type being assessed.

A template CMP has been developed which will be applied to every bushland and wetland reserve. Some reserves may have pre-existing management plans or other documents which may be used and adapted to fit into the new template CMP. The development of CMPs will be undertaken in a staged approach over a period of 5 years, commencing with Conserve and Connect Reserves in 2013. These plans will then be reviewed on a 5-yearly cycle.

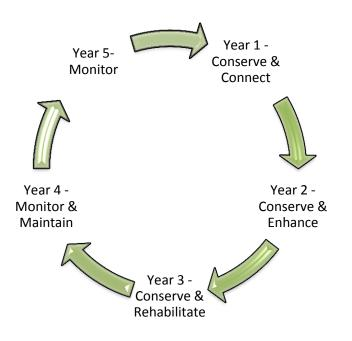


Figure 8: Cycle of Conservation Management Plan Preparation and Review* *Note: there will be flexibility built into the model above and should a CMP not be completed within a given

year, it may be carried forward to the following year.

6.1 Desktop Assessment

Prior to commencing planning for an individual reserve (or group of reserves), Environmental Works Officers undertake a desktop assessment to collect as much information as possible about the particular reserve. This may include information such as:

Size of the reserve







- Review of aerial photography showing vegetated and cleared areas
- Geology, topography and aspect
- Potential habitat corridors surrounding the reserve •
- Pre-1750 and current mapped Ecological Vegetation Classes •
- Contours and location of waterways within and surrounding the reserve •
- Presence of VROTs or AROTs using the Victorian Biodiversity Atlas •
- Known threatening processes •
- Community values and activities •
- History of conservation works previously undertaken •
- Fuel reduction works and reports
- Adjoining landowners or landuse •

Much of this information is available from existing corporate systems such as Geographic Information Systems. Some reserves may have additional information such as:

- Flora and fauna reports •
- NetGain Reports or Offset Management Plans •
- Fire Management Plans •

This information is collected prior to undertaking a field assessment.

6.2 Field Assessment

During the field assessment the Environmental Works Officer collects and records site specific information about the reserve. This includes:

- Native vegetation present on site
- Native/exotic fauna observed or impacts of these species observed •
- Weeds species present on site •
- Undertaking a Vegetation Quality Assessment (Habitat Hectares) •
- Undertaking an Overall Fuel Hazard Assessment •
- Identification of Management Zones •
- Mapping tracks and trails •
- Mapping other assets such as fences, gates and signs •
- Recording other issues such as rubbish, encroachments, •
- Establishing photopoints

6.2.1 Vegetation Quality Assessment

During the site inspection the Environmental Works Officer undertakes a Vegetation Quality Assessment using the Habitat Hectares approach to determine the quality, extent and bioregional conservation significance of the native vegetation within the reserve. This information is used to determine the scope of works required to improve the vegetation quality at the site, but also assists to develop a benchmark to compare change in vegetation quality at the site over-time.

6.2.2 Identifying Management Zones

During the site inspection and using aerial photography, the Environmental Works Officer will determine Management Zones within the reserve including Fuel Management Zones. Table 2 outlines some of the Management Zones which could be identified during the planning of reserve works.





Table 2: Identification of Zones for Reserve Management (adapted from the Warrandyte to Kinglake Habitat Corridor Urban Fringe Weed Management Initiative Operational Plan)

Core Habitat (& Biodiversity Hotspots)

- Areas of Core Habitat provide refuge for native plants and animals to live, reproduce and flourish. Protecting, improving and connecting core habitat areas is the highest priority for nature conservation, to maintain ecological function at a landscape scale.
- Within these Core Habitat areas may be hotspots of biodiversity (Biodiversity Hotspots). Biodiversity Hotspots provide important habitat for the most sensitive species and/or contain a particularly high diversity native plants and animals. The presence of sensitive species and/or habitat means that even low numbers of weeds may significantly impact these areas.
- Core habitat has most of the following attributes:
 - Structurally intact contains under-storey, mid-storey and canopy species with a broad age class distribution (depending on the vegetation type)
 - Support a high diversity of native plants and animals
 - Old growth, hollow bearing trees (although much high quality bushland in Nillumbik has no or few old growth trees due to extensive logging in the past)
 - Contribute to healthy creeks and rivers (when present)
 - Large and connected to other bushland by wide (>50m) corridors of vegetation
 - Support threatened and significant plants and animals

Note: Very little bushland in Victoria meets all these criteria; so consider an area to be core habitat if it contains most of these attributes.

- Because these areas are largely intact, they are resilient to most weed invasion and regenerate easily after control works.
- Weed control has immediate and long-term benefits.







Rehabilitation Areas

- Rehabilitation areas are areas of lower quality bushland compared to core habitat. These areas may:
 - Be missing important structural elements (e.g. under-storey, mid-storey or canopy species)
 - Have a moderate or low diversity of native species
 - Be isolated within an agricultural or urban landscape
 - Have been subject to significant disturbance in the past
- Although degraded these areas may:
 - provide a buffer to weed and pest animal invasion between cleared areas and core habitat
 - provide corridors for movement of animals between areas of core habitat
 - provide habitat for the more common native plants and animals
- Rehabilitation areas are:
 - prone to weed invasion and may provide a source of weeds to core habitat
 - don't regenerate easily after control works and are therefore subject to reinvasion by weeds
- Weed control has limited benefits in the short-term except to protect surrounding core habitat and prevent further degradation.
- In the long-term, concerted effort in these areas provide the greatest opportunity to expand the areas
 of core habitat and improve ecological function at a landscape scale.



Cleared/degraded areas

- Cleared or degraded areas are areas that support mostly exotic and few native plants
- Cleared or degraded areas:
 - are often heavily invaded by weeds and may provide a source of weeds to other areas
 - don't regenerate easily after control works and are therefore subject to reinvasion by weeds.
- Weed control has limited benefits except to manage source infestations that may spread into higher quality areas.
- Weed control will probably require a significant change in associated land management (e.g. restrict disturbance and manage nutrient inputs (e.g. exclude stock & rabbits)
- Cleared or degraded areas provide a potential for revegetation of native species to buffer or link core habitat areas.







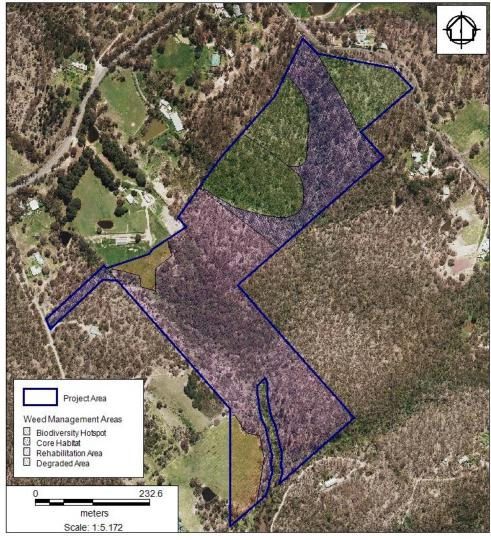


Figure 9: Example of establishing management zones – Bulwidj Reserve



7 Works Planning & Works Implementation

7.1 Works Planning

On an annual basis, Council's Environmental Works Officers prepare annual works plans using the template below (Figure 10).

These annual works plans are linked to a longer-term 5 year strategic management goal for addressing a threatening process or improving habitat quality. The management objective should be based on the level of service outlined in 5.2 Establishing Level of service.

Works plans define specific goals and actions to address a threatening process or improve habitat conservation value. It should bring together the identification of natural values, areas to be protected, identification of threats and the over-arching levels of service.

			Year 1	Year 1				Year 1				Year 2
Works	Plan						Actual Works					
Works ID	Weed/ Threat /Issue	Five year goal	Action	Control Method/s	Timing	Estimated Time (hrs)	Estimated Cost (\$ exGST)					

Figure 10: Example of a Works Plan Template

7.2 Works Implementation

Conservation works within bushland and wetland reserves are undertaken by professional environmental contractors and Friends Groups members. The two primary documents for guiding the implementation of on-ground works are:

- Contractor Environmental Specifications 2013
- Contractor Reporting Procedure
- Friends Group Manual 2012

These documents detail what works can be undertaken in Council's bushland and wetland reserves by Contractors and Friends Groups and how these works will be delivered. These documents also outline OH&S requirements for Contractors and Friends Groups and how these will be managed by the Environmental Works Team.





8 Monitoring and Review

8.1 Review of Regional Prioritisation

The regional prioritisation of Council's bushland and wetland reserves will be reviewed on a five-yearly cycle. This will involve reviewing all information pertaining to the reserves at a regional level and how they compare to each other.

However, at any time and individual reserves priority may be reviewed as information becomes available. This may be due to a variety of reasons such as the identification of a previously unknown or undetected threatened species at the site, or the establishment of a new Friends/Community Group.

In addition, Council often receives new parcels of land as a result of land purchases, developer contributions or as a result of becoming a Committee of Management. As these parcels of land are transferred to Council they will be reviewed to determine their regional prioritisation and level of service.

8.2 Review of Conservation Management Plans

The review of Conservation Management Plans for Council's bushland and wetland reserves will be reviewed on a five-yearly cycle as outlined in Figure 8. This review will involve updating the CMP with new information relating to the reserve and undertaking a review of the original Habitat Hectares Assessment.

The updated CMP should also include a review/analysis of the previous five-years of onground works and establish if these works have achieved or met the original objectives. The aims of reviewing the CMPs will be to determine:

- Has the condition of the native vegetation improved?
- Has there been an increase in suitable habitat, or cover and abundance of threatened species?

8.3 Annual Works Review

The Environmental Works Officer will undertake an annual review of the works plan. This review will aim to determine:

- Accurate estimations of costs and hours
- Actions have been completed as planned
- A reduction in costs over time and a reduction in time spent on managing threatening processes
- Reduction in weed cover and abundance
- Objectives have been achieved or exceeded

Based on the outcomes of the annual works review, Environmental Works Officers may:

- Review the works plan change goals, actions, estimations of costs and time
- Change resource allocations (money and time)
- Change methods of addressing threatening processes
- Change goals or actions





8.4 Contractor Reporting Procedure

Environmental Works *Contractor Reporting Procedure,* contains the reporting procedures for contractors for Nillumbik Shire Council's bushland reserves. This procedure is designed to allow contractors to easily collect meaningful information, helping Council and contractors to:

- plan works
- report achievements
- invoice works

- justify expenditure
- keep a history of reserves

Figure 11: Works planning, mapping and reporting procedure for contractors

8.5 Photo-point Monitoring

Photopoints are used to provide a visual record of changes overtime. Council uses photopoints to demonstrate how issues such as vegetation condition and weed cover change. In general photos are taken in spring and repeated once a year.





Figure 12: Example of photopoint (growth of grassy weeds before and after a wet year)



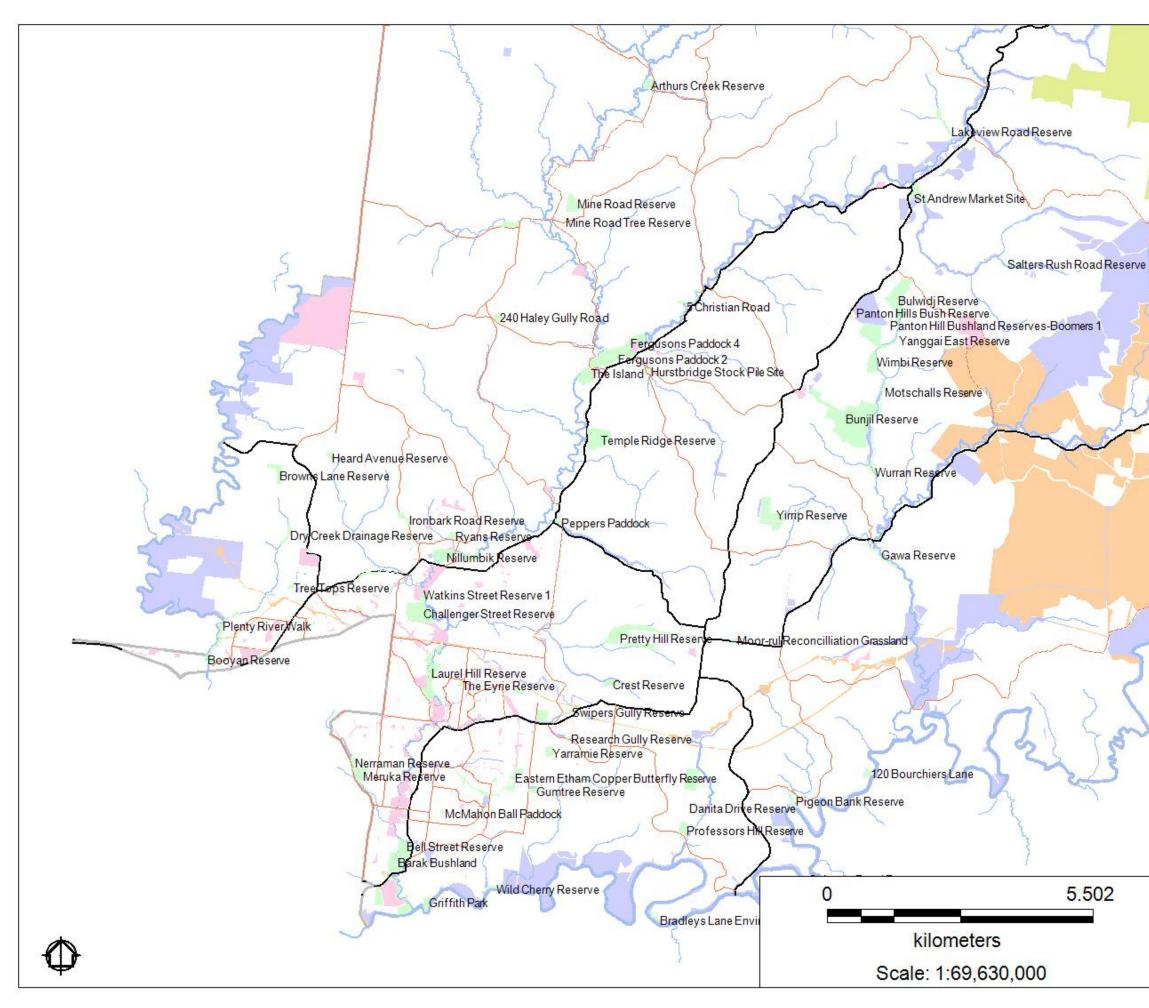


Keighery, B.J 1994, *Bushland plant survey. A guide to plant community survey for the community*. Wildflower Society of WA (Inc.), Nedlands, Western Australia.

Manningham City Council 2012, *Healthy Habitats – Bushland Management Strategy for Council Managed Land*, Manningham City Council.

Nillumbik Shire Council 2013, *Urban Fringe Weed Management Operational Plan*, Report prepared by Nillumbik Shire Council for the Urban Fringe Weed Management Project.







Appendix B - Bushland Reserves Table

Reserve Name	Asset Id	Area (ha)
Danita Drive Reserve	91920	0.11
Diosma Road Reserve	92020	0.17
Pitt Street Environmental Reserve	92090	0.25
McMahon Ball Paddock	91941	0.30
Panton Hill Bushland Reserves-Boomers 1	92194	0.31
Mine Road Tree Reserve	91952	0.33
Panton Hills Bush Reserve	92197	0.36
Research Gully Reserve	92154	0.38
Alistair Knox Wetland	91872	0.42
Meander Knowles Reserve	92042	0.65
Moor-rul Reconcilliation Grasslands	91924	0.66
Fergusons Paddock 1	91911	0.72
Western Eltham Copper Butterfly Reserve	92024	0.74
Quarry Reserve	100489	0.78
David Hockney Environmental Reserve	92142	0.86
Yan Yean Road Environment Reserve	92117	0.89
Hurstbridge Stock Pile Site	91908	0.93
The Eyrie Reserve	91892	0.97
Tree Tops Reserve	92109	1.01
Lenister Farm	92166	1.13
Booyan Reserve	91965	1.22
Motschalls Reserve	92196	1.26
Eastern Eltham Copper Butterfly Reserve	91881	1.47
Peppers Paddock	91931	1.48
Bradleys Lane Environment Reserve	92141	1.48
Nerraman Reserve	91900	1.49
The Island	100488	1.49
Heard Avenue Reserve	91973	1.60
St Andrew Market Site	91906	1.60
Dianella Court Reserve	114208	1.72
Gumtree Reserve	100492	1.76
Watkins Street Reserve 1	91977	1.80
Research SEC Easement	91882	1.81
Yarra Valley Water Eltham Copper Butterfly	100486	1.81

	Asset Id	
Lenister Farm	92163	1.87
Kalbar Environmental Reserve	91960	1.92
Swipers Gully Reserve	91948	1.93
Wild Cherry Reserve	91895	2.08
Salters Rush Road Reserve	92147	2.18
Dianella Court Wetland	114,208	
240 Haley Gully Road	91935	2.19
Lenister Farm Wetlands	92167	2.20
Ryans Reserve	91966	2.23
Fergusons Paddock 3	91914	2.25
Wurran Reserve	92202	2.42
Osborne Road Reserve	91954	2.43
Bell Street Reserve	213130	2.50
Yanggai East Reserve	92199	2.53
Pigeon Bank Reserve	91956	2.57
120 Bourchiers Lane	91905	2.63
Ironbark Road Reserve	114224	2.66
Dry Creek Drainage Reserve	92161	2.70
Nillumbik Park	92056	2.79
Windy Mile Tree Reserve	92058	2.90
Eltham Lower Park	92165	2.92
Gipson Street Reserve	92009	3.40
Campbell Street Reserve	91978	3.47
Yarramie Reserve	91963	3.52
Arthurs Creek Reserve	91939	3.76
Gawa reserve	92204	3.76
Jack Bassett Reserve	92121	3.87
Crest Reserve	91918	3.91
Hurstbridge Horse and Pony Club Reserve	91912	3.92
Long Gully Road Reserve	92201	4.02
St Andrew Market Site	92170	4.04
Lakeview Road Reserve	91942	4.12
Griffith Park	92150	4.17
Professors Hill Reserve	91921	4.43
5 Christian Road	91909	4.72



	Asset Id	
Woodridge Linear Reserve	91888	5.29
Browns Lane Reserve	114225	5.46
Research Park	91949	5.48
Wingrove Park	92169	6.15
Ben Friley Reserve	91929	6.29
Meruka Reserve	91898	6.88
Plenty River Walk	92148	6.92
Nillumbik Reserve	92008	7.45
Mine Road Reserve	91953	8.11
Wimbi Reserve	92200	8.59
Fergusons Paddock 4	91910	9.22
Barak Bushland	92082	9.61
Laurel Hill Reserve	91975	9.69
Murrays Wetland	92134	9.89
The Chase Reserve	91907	11.21
Yanggai Reserve	92198	15.18
Fergusons Paddock 2	91913	15.93
Temple Ridge Reserve	91930	17.45
Yirrip Reserve	92203	18.37
Challenger Street Reserve	91976	19.49
Bulwidj Reserve	92195	21.26
St Andrew Horse and Pony Club Reserve	91916	21.68
Pretty Hill Reserve	91927	25.01
Bunjil Reserve	92193	67.75



Page 27

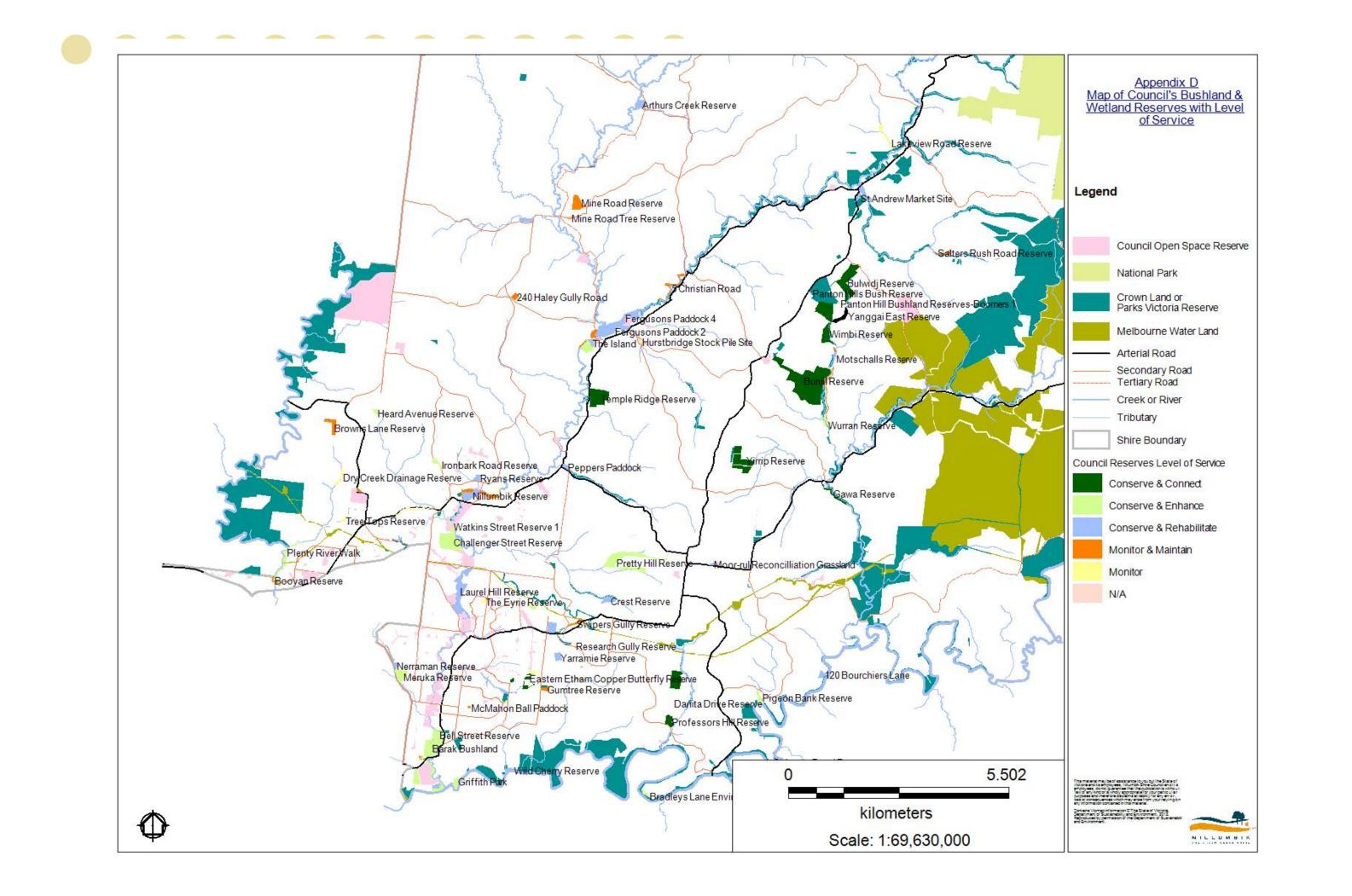
Appendix C - Reserves Priority Setting Tool

CriteriaRationaleWeightingLevelScoreLevel of SignificanceA BioSite is a physical area of land or particular atributes, such as the presence of rare or threatened flora, fauna or habitat required for their survival and/or are or threatened flora, found or and/or threatened flora, found or and/or are retriverationed.National3Natiove Vegetation condition0111Natiove Vegetation communities.National discussion65Native Vegetation communities.9151Condition ta reserve level was undertaken to determine what the from Pristnene obvious signs on disturbance to Completely Degraded.8911Ecological SignificanceA bioregional conservation status is provided for each EVC within a bioregion.5111 <th>Ecological Criteria</th> <th></th> <th></th> <th></th> <th></th>	Ecological Criteria				
Level of Significance A BioSite is a physical area of land or water containing biological assets with presence of rare or threatened flora, isuna or habitat required for their survival and/or rare or threatened flora, isuna or habitat required for their survival and/or rare or threatened flora, isuna or habitat required for their survival mand/or rare or threatened vegetation communities. X 2 Regional (Cacal) 1 Natione Vegetation communities. A rapid assessment of vegetation condition t a reserve level was condition t a reserve level was nudertaken to determine what the quality of vegetation was. Scores ranked from Prisine-no obvious signs on disturbance to Completely Degraded. Yery Good 4 Vegetation Conservation Value A loregional conservation status is provided for each EVC within a bioregional condition. Findangered 5 Vegetation Conservation value A loregional conservation status is provided for each EVC within a bioregional condition. Findangered 3 Value A loregional conservation status is provided for each EVC within a bioregional condition. National 3 NEROC Assessment Dat X11 Rare 4 A labitat Link Yery Figund 3 Habitat Link Yery High 3 Habitat Link Yery High 3 Habitat Link Yery High 3	Criteria	Rationale	Weighting	Level	Score
Site of Biological significanceState3Site of Biological significanceFarme or habitat required for their survial and/or are or threatened flora, rana or habitat required for their survial and/or are or threatened vegetation communities.X 2Regional (Local Local1Native Vegetation condition at a reserve level was on Keighery 1994)Arapid assessment of vegetation condition at a reserve level was of vegetation may socres ranked form Pristine-no obvious signs on disturbance to Completely Degraded.Pristine (Rodal degraded)6Ecological bioregional conservation status is provided for each EVC within a bioregional conservation condition.X 1Endangered Rare5Ecological bioregional conservation status is provided for each EVC when condition.National33Ecological SignificanceArapid assessment of the current compared to its pre-1750 extent and condition.X 1Endangered Rare5Ecological significanceArapid scale provided for each EVC, when condition.X 1State Peled (A 10)2Ecological significanceFaunal significanceNational333Arapid scale provided for each EVC when condition.National3333Ecological significanceFaunal significanceNational333333333333333333333333333<		•			
State				National	4
Site of Biological significancepresence of rare or threatened flora, survival and/or rare or threatened flora, condition ta reserve to every and or disturbance to Completely Degraded.X 2 Pristine Pristine-no obvious signs on disturbance to Completely Degraded.Pristine (Pristine-no brival significancePristine or divious significancePristine or divious significancePristine (Pristine-no brival significance)Pristine (Pristine-no b				State	3
Local1survival and/or rare threatened vegetation communities.Local1Native Vegetation conditionNone0Vegetation condition at a reserve level was undertaken to determine what the quality of vegetation was. Scores ranked from Pristine-no obvious signs on disturbance to Completely Degraded.Pristine61994)A bioregional conservation status is provided for each EVC within a bioregional conservation status is provided for each EVC within a bioregional conservation status is provided for each EVC within a compared to its pre-1750 extent and completely DegradedEndangered5Rare Leas Concern1Vulnerable3NEROC Assessment JState2Regional conservation.13Sites of Faunal SignificanceState2Habitat LinkImage and the communities1Habitat LinkImage and the communities2Habitat LinkImage and the communities1 <t< td=""><td>Site of Biological</td><td></td><td>X 2</td><td>Regional</td><td>2</td></t<>	Site of Biological		X 2	Regional	2
vegetation communities.None0Native Vegetation ConditionVegetation condition at a reserve level was undertaken to determine what the quality of vegetation condition at a reserve level was undertaken to determine what the quality of vegetation was. Scores ranked from Pristine-no obvious signs on disturbance to Completely Degraded.Pristine1994)A bioregional conservation status is provided for each EVC within a oloregional conservation.EndangeredSiRare A bioregional conservation status is provided for each EVC within a oloregional conservation status is provided for each EVC when compared to its pre-1750 extent and quality of each EVC, when condition.NationalSiNEROC AssessmentIt is a measure of the current extent and quality for each EVC, when compared to its pre-1750 extent and condition.National3NEROC AssessmentIt is a measure of the current extent and quality for each EVC, when compared to its pre-1750 extent and point for each EVC, when compared to its pre-1750 extent and point for each EVC, when compared to its pre-1750 extent and point for each EVC, when compared to its pre-1750 extent and point for each EVC, when compared to its pre-1750 extent and point for each EVC, when compared to its pre-1750 extent and point for each EVC, when compared to its pre-1750 extent and point for each EVC, when compared to its pre-1750 extent and point for each EVC, when compared to its pre-1750 extent and point for each EVC, when compared to its pre-1750 extent and point for each EVC, when compared to its pre-1750 extent and point for each EVC point for each EVC point for each EVC point for	Significance	·		Local	1
Native Vegetation ConditionTogetation conditionVegetation Condition Condition tat a reserve level was undertaken to determine what the quality of vegetation mass. Scores ranked from Pristine-no obvious signs on disturbance to Completely Degraded.Pristine62Good3Modified / Revegetation form Pristine-no obvious signs on disturbance to Completely Degraded.Condition (Pased (Pased)3Ecological Vegetation Class Bioregional Conservation.A bioregional conservation status is provided for each EVC within a bioregion. It is a measure of the current extent and quality for each EVC, when condition.1NEROC Assessment DataX 1Rare4Value33Sites of Faunal SignificanceState2Habitat LinkState22Habitat LinkLeast Concern1Habitat LinkThreatened Flora & Faunal Significance21Habitat LinkContains Nationally Endangered SpeciesX 1Regional Regional3FloraContains Nationally Endangered SpeciesX 2Present Abient1FloraContains Nationally Endangered SpeciesX 2Present Abient1				None	0
Vegetation condition (bases condition at a reserve level was undertaken to determine what the quality of vegetation was. Scores ranked from Pristine-no obvious signs on disturbance to Completely Degraded.Y soPristine (Condition (Case) (Condition (Case) (Condition (Case))Quality of vegetation was. Scores ranked (Condition (Case))Quality of vegetation was. Scores ranked (Case)Pristine-Quality of vegetation was. Scores ranked (Condition (Case))Quality of vegetation was. Scores ranked (Case)Pristine-Quality of vegetation was. Scores ranked (Case)Quality of vegetation was. Scores ranked (Case)Quality of vegetation was. Scores ranked (Case)Quality of vegetation was. Scores ranked (Case)Pristine-Quality of vegetation was. Scores ranked (Case)Quality of vegetation was. Scores ranked (Case)Pristine-Quality of vegetation was. Scores ranked (Case)Quality of vegetation was. Scores ranked (Case)Quality of vegetation was. Scores ranked (Case)Quality of vegetation was. Scores ranked (Case)Qual	Native Vegetation				
Vegetation condition is a reserve level was undertaken to determine what the quality of vegetation was. Scores ranked from Pristine-no obvious signs on disturbance to Completely Degraded.Very Good41994)Good31994)Abioregional conservation status is provided for each EVC within a bioregion. It is a measure of the current extent and quality for each EVC, when condition.Endangered41000000000000000000000000000000000000				Pristine	6
Vegetation condition is a reserve level was undertaken to determine what the quality of vegetation was. Scores ranked from Pristine-no obvious signs on disturbance to Completely Degraded.Very Good41994)Good31994)Abioregional conservation status is provided for each EVC within a bioregion. It is a measure of the current extent and quality for each EVC, when condition.Endangered41000000000000000000000000000000000000				Excellent	
Condition (based on Keighery 1994)undertaken to determine what the quality of vegetation was. Scores ranked from Pristine-no obvious signs on disturbance to Completely Degraded.X 5Good31994)A bioregional conservation status is provided for each EVC within a bioregional conservation ValueA bioregional conservation status is provided for each EVC, when and quality for each EVC, when compared to its pre-1750 extent and condition.Findangered5NEROC Assessment DataNational State3NEROC Assessment DataNational State3Netro C Assessment DataNational State3National SignificanceState2Habitat LinkNational Link3Habitat SignificanceNetro Compared Social Regional3Habitat SignificanceNational Link3Habitat SignificanceNational Regional3Habitat SignificanceNationally Endangered SpeciesX1National StateFloraContains Nationally Endangered SpeciesX2Present1MationalAbitat None13SignificanceNationally Endangered SpeciesX2Present1FloraContains Nationally Endangered SpeciesX2Present1Abitat SignificanceState11SignificanceNationally Endangered SpeciesX2Present1SignificanceStateState11NandState11 <t< td=""><td>Vagatation</td><td rowspan="5">condition at a reserve level was undertaken to determine what the quality of vegetation was. Scores ranked from Pristine-no obvious signs on</td><td></td><td></td><td></td></t<>	Vagatation	condition at a reserve level was undertaken to determine what the quality of vegetation was. Scores ranked from Pristine-no obvious signs on			
In Keighery 1994) quality of vegetation was. scores ranked from Pristine-no obvious signs on disturbance to Completely Degraded. Modified / Revegetation 2 In Personal Completely Degraded. Degraded 1 Completely degraded 0 Recological Vegetation Class Bioregional Conservation Value A bioregional conservation status is provided for each EVC within a bioregion. It is a measure of the current extent and quality for each EVC, when condition. X 1 Rare 4 Nulerable 2 NEROC Assessment Data Depleted 2 NEROC Assessment Data X 1 State 2 National 3 Significance None 0 Habitat Link Personal Regional 2 Name 0 0 Habitat Significance None 0 Significance 0 0 Habitat Significance 0 0 Significance Present 0 Habitat Significance 0 <td>Condition (based</td> <td>X 5</td> <td></td> <td></td>	Condition (based		X 5		
disturbance to Completely Degraded. Degraded 1 Degraded 0 Conservation class A bioregional conservation status is provided for each EVC within a bioregion. It is a measure of the current extent and quality for each EVC, when condition. Rare 4 National conservation status is provided for each EVC within a bioregion. It is a measure of the current extent and quality for each EVC, when condition. Vulnerable 3 NEROC Assessment Data Depleted 2 2 NEROC Assessment Data National 3 Sites of Faunal Significance State 2 Abitat Link A bioregional conservation status State 2 Habitat Link A bioregional conservation conservation status 3 3 Habitat Link A bioregional conservation	on Keighery 1994)		χ.		
Cological Vegetation Class Bioregional Conservation status is provided for each EVC within a bioregion. It is a measure of the current extent and quality for each EVC, when compared to its pre-1750 extent and condition.Endangered Rare5 Rare4 A Depleted3 Concern3 	,				
Ecological Vegetation Class Bioregional ConservationA bioregional conservation status is provided for each EVC within a bioregion. It is a measure of the current extent and quality for each EVC, when compared to its pre-1750 extent and condition.Endangered5 Rare4 A Depleted3 Contains Nationally Endangered Species3 Contains Nationally Endangered Species2 State2 Rare4 Rare4 Contains Nationally Endangered Species3 Contains Nationally Endangered Species2 State2 Rare4 Rar					
Ecological Vegetation Class Bioregional Conservation Value A bioregional conservation status is or ach EVC within a bioregional conservation Value Rare 4 Conservation Value provided for each EVC within a bioregion. It is a measure of the current extent and quality for each EVC, when compared to its pre-1750 extent and condition. X 1 Rare 4 Nercos Depleted 2 2 Least Concern 1 NEROC Assessment Data X 1 State 2 Sites of Faunal Significance National 3 3 Habitat Link Foreignal 1 None 0 Habitat Significance X 1 Regional 1 1 Habitat Significance X 1 None 0 2 Habitat Link Foreigna X 1 None 0 2 Habitat Significance X 1 None 0 2 2 Habitat Significance Threatened Flora & Fauna None 0 2 2 2 Flora Contains Nationally Endangered Species X 2 Present 1 3 3 3 3 3 3 3		provided for each EVC within a bioregion. It is a measure of the current extent and quality for each EVC, when compared to its pre-1750 extent and	X 1		
Vegetation Class Bioregional Conservation ValueProvide for each EVC within a bioregion. It is a measure of the current extent and quality for each EVC, when compared to its pre-1750 extent and condition.X 1KareKare3NEROC Assessment DataLeast Concern111 <t< td=""><td>Ecological</td><td></td><td></td></t<>	Ecological				
Bioregonal Conservation Value extent and quality for each EVC, when compared to its pre-1750 extent and condition. X 1 Vulnerable 2 NEROC Assessment Least Concern 1 NEROC Assessment Depleted 2 Sites of Faunal Significance National 3 Habitat Link Form State 2 Habitat Link Form Regional 1 Habitat Link Form National 2 Habitat Link Form Regional 1 Habitat Link Form Nane 0 Habitat Link Form Nane 0 Habitat Link Form None 0 Habitat Link Form None 0 Habitat Significance Very High 3 Habitat Significance Very High 3 Flora Threatened Flora & Faunal None 0 Strengt Flora Strengt Flora None 0 Flora Contains Nationally Endangered Species X2 Present	Vegetation Class				
ValueCompared to its pre-1/50 extent and condition.Depicted2RegionalLeast Concern1NEROC Assessment Data3Sites of Faunal SignificanceAntional3Sites of Faunal SignificanceAntional3Habitat LinkAntionalAntional3Habitat LinkAntionalAntional3FloraContains Nationally Endangered SpeciesX2Present1AntionalAntionalAntional33FloraContains Nationally Endangered SpeciesX2Present1AntionalAntionalAntional33Habitat LinkAntionalAntional33Habitat LinkAntionalAntional33Habitat LinkAntionalAntional33Habitat LinkAntionalAntional33<	-				
NEROC Assessment Data Sites of Faunal Significance Habitat Link Habi	Value			Depleted	2
Sites of Faunal SignificanceNational3Sites of Faunal SignificanceA44Habitat LinkAA00Habitat LinkAA10Habitat SignificanceAA10Habitat SignificanceAA10Habitat SignificanceAA00Habitat SignificanceAA00Habitat SignificanceAA00FloraContains Nationally Endangered SpeciesA2Present1FloraContains Nationally Endangered SpeciesA2Absent0				Least Concern	1
Sites of Faunal SignificanceStateState2SignificanceRegional1Habitat LinkFor the second s	NEROC Assessmen	t Data			
SignificanceX 1Regional1SignificanceNone0Habitat LinkX 1Regional2Habitat LinkX 1District1None000Habitat SignificanceVery High3Habitat SignificanceHigh2None00Habitat SignificanceThreatened Flora & Fauna1None0Habitat SignificanceFloraOntains Nationally Endangered SpeciesX2Present1Absent0	Sites of Found				
Habitat LinkNone0Habitat LinkARegional2Habitat LinkX 1District1None000Habitat SignificanceVery High3Habitat SignificanceHigh2Threatened Floras & FaunaNone0Threatened SpeciesYanPresentPresent1Absent0			X 1		
Habitat LinkX 1District1None000None000Habitat SignificanceHigh20Habitat Significance100None000Threatened Foura1FloraPresent1Nationally Endangered SpeciesX2Present1Absent0000	0				
None0Habitat SignificanceVery High3Habitat SignificanceHigh2Medium11None00Threatened Forus & FaunaFloraPresent1None1Absent0				Regional	2
$ \begin{array}{l} \mbox{Habitat}\\ \mbox{Significance} \end{array} & \begin{array}{l} \mbox{Very High} & 3 \\ \mbox{High} & 2 \\ \mbox{High} & 1 \\ \mbox{Medium} & 1 \\ \mbox{None} & 0 \end{array} \end{array} \\ \mbox{Threatened For a Fauna} & \begin{array}{l} \mbox{None} & 1 \\ \mbox{None} & 0 \end{array} \end{array} \\ \mbox{Flora} & \begin{array}{l} \mbox{Original High} & 1 \\ \mbox{None} & 0 \end{array} \end{array} \\ \mbox{High} & \begin{array}{l} \mbox{High} & 1 \\ \mbox{None} & 0 \end{array} \end{array} \\ \mbox{High} & \begin{array}{l} \mbox{High} & 1 \\ \mbox{None} & 0 \end{array} \end{array} \\ \mbox{High} & \begin{array}{l} \mbox{High} & 1 \\ \mbox{High} & 1 \end{array} \end{array} \\ \mbox{High} & \begin{array}{l} \mbox{High} & 1 \end{array} \end{array} \\ \mbox{High} & \begin{array}{l} \mbox{High} & 1 \end{array} \end{array} \\ \mbox{High} & \begin{array}{l} \mbox{High} & 1 \end{array} \end{array} \\ \mbox{High} & \begin{array}{l} \mbox{High} & 1 \end{array} \end{array} \\ \mbox{High} & \begin{array}{l} \mbox{High} & 1 \end{array} \end{array} \\ \mbox{High} & \begin{array}{l} \mbox{High} & 1 \end{array} \end{array} \\ \mbox{High} & \begin{array}{l} \mbox{High} & 1 \end{array} \end{array} \\ \mbox{High} & \begin{array}{l} \mbox{High} & 1 \end{array} \end{array} \\ \mbox{High} & \begin{array}{l} \mbox{High} & 1 \end{array} \end{array} \\ \mbox{High} & \begin{array}{l} \mbox{High} & 1 \end{array} \end{array} \\ \mbox{High} & \begin{array}{l} \mbox{High} & 1 \end{array} \end{array} \\ \mbox{High} & \begin{array}{l} \mbox{High} & 1 \end{array} \end{array} \\ \mbox{High} & \begin{array}{l} \mbox{High} & 1 \end{array} \end{array} \\ \mbox{High} & \begin{array}{l} \mbox{High} & 1 \end{array} \end{array} \\ \mbox{High} & \begin{array}{l} \mbox{High} & 1 \end{array} \end{array} \\ \mbox{High} & \begin{array}{l} \mbox{High} & 1 \end{array} \end{array} \\ \mbox{High} & \begin{array}{l} \mbox{High} & 1 \end{array} \end{array} \\ \mbox{High} & \begin{array}{l} \mbox{High} & 1 \end{array} \end{array} \\ \mbox{High} & \begin{array}{l} \mbox{High} & 1 \end{array} \end{array} \\ \mbox{High} & \begin{array}{l} \mbox{High} & \begin{array}{l} \mbox{High} & 1 \end{array} \end{array} \\ \mbox{High} & \begin{array}{l} \mbox{High} & \begin{array}{l} \mbox{High} & 1 \end{array} \end{array} \\ \mbox{High} & \begin{array}{l} \mbox{High} & \begin{array}{l} \mbox{High} & 1 \end{array} \end{array} \\ \mbox{High} & \begin{array}{l} \mbox{High} & \begin{array}{l} \mbox{High} & 1 \end{array} \end{array} \\ \mbox{High} & \begin{array}{l} \mbox{High} & \begin{array}{l}$	Habitat Link		X 1	District	1
Habitat SignificanceHigh2 Medium1SignificanceNone0Threatened Flora & FaunaFloraOraling Nationally Endangered SpeciesY2Present1Absent0				None	0
Significance X 1 Medium 1 None 0 Threatened Flora & Fauna Flora Contains Nationally Endangered Species X2 Present 1 Absent 0				Very High	3
Medium 1 None 0 Threatened Flora & Fauna Flora Contains Nationally Endangered Species X2 Present 1 Absent 0	Habitat		X 1	-	2
Threatened Flora & Fauna Flora Contains Nationally Endangered Species X2 Present 1 Absent 0	Significance		X 1		
Flora Contains Nationally Endangered Species X2 Present 1 Absent 0				None	0
Flora Contains Nationally Endangered Species X2 Absent 0		Threatened F	lora & Fauna		
Absent 0	Flora	Contains Nationally Endangered Species	٧٦	Present	1
Flora Contains Victorian Rare or Threatened X2 Present 1	ΠΟΓα	Contains Nationally Litualizered species	72	Absent	0
	Flora	Contains Victorian Rare or Threatened	X2	Present	1



	Flora Species		Absent	0	
_			Present	1	
Fauna	Contains Nationally Endangered Species	X2	Absent	0	
Fauna	Contains Victorian Rare or Threatened	X2	Present	1	
l'autia	Fauna Species	72	Absent	0	
Natural Features					
Wetland or	The presence of wetlands or waterways provides variety and dimensions to the	X1	Present	1	
Waterway	habitat arrangement		Absent	0	
Shape & Size					
			Greater than 10ha	5	
	Louron moon was and mound likely to		5-10ha	4	
Reserve Size	Larger reserves are more likely to support viable and resilient communities	X 1	2-5ha	3	
	support viable and resilient communities		1-2ha	2	
			0-1ha	1	
	Larger more rounded/square shaped reserves are more likely to have less edge effects and provide better habitat quality as compared to long and thin		Circular, square	6	
			Oval, rectangular	5	
			Irregular with few indentations	4	
			Irregular with many indentations	3	
Reserve Shape		X 1	Long and thin with large	5	
neserve snape		×1		2	
	shaped reserves		proportion greater than 50m wide	2	
			Long and thing with large		
			proportion less than 50m wide	1	
Community Value	s Criteria				
Criteria	Rationale	Weighting	Level	Score	
Community Use					
Active Community	Presence of an active Friends Group at a	Х З	Present	1	
Group	site would increase the community value and priority	× 3	Absent	0	
			High	3	
D		<u> </u>	Medium	2	
Recreational Use		X 1	Low	1	
			None	0	
Heritage Significan	ce				
Known European			Present	1	
Historical /					
Cultural Values		X 1	Absent	0	
Known			Present	1	
Indigenous		V A			
Indigenous Historical /		X 1	Absent	0	





Appendix E - Reserves by Level of Service

Reserve NameAsset Id ScorePrioritisation ScoreLevel of ServiceThe Eyrie Reserve918929MonitorDiosma Road Reserve9202011MonitorResearch Gully Reserve9215413MonitorDianella Court Reserve11420813MonitorDianella Court Reserve9210916MonitorDry Creek Drainage Reserve9216116MonitorDry Creek Drainage Reserve9216116MonitorUnry Mile Tree Reserve9205817MonitorHurstbridge Stock Pile Site9190819MonitorDanita Drive Reserve9192020MonitorLakeview Road Reserve9194220Monitor & MaintainGipson Street Reserve9194220Monitor & MaintainBooyan Reserve9196522Monitor & MaintainBooyan Reserve9196522Monitor & MaintainGuttree Reserve10049224Monitor & MaintainYan Yean Road Environment Reserve9211724Monitor & MaintainYan Yean Road Reserve9195327Monitor & MaintainMine Road Reserve9195227Monitor & MaintainMine Road Reserve9214728Monitor & MaintainMine Road Reserve9215330Conserve & RehabilitatePeppers Paddock 39191429Monitor & MaintainMine Road Reserve9214728Monitor & MaintainMine Road Reserve92147<	-		Conservation	
The Eyrie Reserve918929MonitorDiosma Road Reserve9202011MonitorResearch Gully Reserve9215413MonitorResearch SEC Easement9188213MonitorDianella Court Reserve11420813MonitorTree Tops Reserve9210916MonitorDry Creek Drainage Reserve9216116MonitorWindy Mile Tree Reserve9920817MonitorHurstbridge Stock Pile Site9190819MonitorDanita Drive Reserve9192020MonitorLakeview Road Reserve9194220MonitorMidhano Ball Paddock9194121Monitor & MaintainGipson Street Reserve9200921Monitor & MaintainBooyan Reserve9196522Monitor & MaintainSonjers Gully Reserve9190924Monitor & MaintainGurtree Reserve9193525Monitor & MaintainYan Yean Road Environment Reserve9204227Monitor & MaintainYan Yean Road Reserve9195227Monitor & MaintainInne Road Reserve9195227Monitor & MaintainMine Road Reserve9219630Conserve & RehabilitateMine Road Reserve9219630Conserve & RehabilitatePeppers Paddock9193130Conserve & RehabilitateReserve9196630Conserve & RehabilitatePeppers Paddock9193130Conserve & Rehabili	Reserve Name	Asset Id		Level of Service
Diosma Road Reserve9202011MonitorResearch Gully Reserve9215413MonitorResearch SEC Easement9188213MonitorDianella Court Reserve9210916MonitorDire Tops Reserve9210916MonitorDry Creek Drainage Reserve9216116MonitorWindy Mile Tree Reserve9205817MonitorHurstbridge Stock Pile Site9190819MonitorDanita Drive Reserve9194220MonitorLakeview Road Reserve9194220MonitorMcMahon Ball Paddock9194121Monitor & MaintainGipson Street Reserve9200921Monitor & MaintainBooyan Reserve9196522Monitor & MaintainBooyan Reserve9190624Monitor & MaintainGumtree Reserve9190924Monitor & MaintainYan Yean Road Environment Reserve9211724Monitor & Maintain240 Haley Gully Road9195325Monitor & MaintainBrowns Lane Reserve9195327Monitor & MaintainMine Road Reserve9220128Monitor & MaintainMine Road Reserve9219227Monitor & MaintainIn Road Reserve9220128Monitor & MaintainIs or Serve9195327Monitor & MaintainMine Road Reserve9221630Conserve & RehabilitateMine Road Reserve9214728Monitor & Maintain			Score	
Research Gully Reserve9215413MonitorResearch SEC Easement9188213MonitorDianella Court Reserve9210916MonitorTree Tops Reserve9210116MonitorDry Creek Drainage Reserve9216116MonitorWindy Mile Tree Reserve9205817MonitorHurstbridge Stock Pile Site9190819MonitorDanita Drive Reserve9192020MonitorLakeview Road Reserve9194220MonitorMcMahon Ball Paddock9194121Monitor & MaintainGipson Street Reserve9200921Monitor & MaintainSwipers Gully Reserve9194821Monitor & MaintainBooyan Reserve9196522Monitor & MaintainGumtree Reserve10049224Monitor & MaintainYan Yean Road Environment Reserve9217224Monitor & Maintain240 Haley Gully Road9193525Monitor & MaintainBrowns Lane Reserve9204227Monitor & MaintainMine Road Tree Reserve9195227Monitor & MaintainMine Road Reserve9219228Monitor & MaintainMine Road Reserve9219227Monitor & MaintainMine Road Reserve9219227Monitor & MaintainInne Road Reserve9219227Monitor & MaintainSalters Rush Road Reserve9219330Conserve & RehabilitatePeppers Paddock91931 <t< td=""><td>The Eyrie Reserve</td><td>91892</td><td>9</td><td>Monitor</td></t<>	The Eyrie Reserve	91892	9	Monitor
Research SEC Easement9188213MonitorDianella Court Reserve11420813MonitorTree Tops Reserve9210916MonitorDry Creek Drainage Reserve9216116MonitorWindy Mile Tree Reserve9205817MonitorHurstbridge Stock Pile Site9190819MonitorDanita Drive Reserve9192020MonitorLakeview Road Reserve9194220MonitorMcMahon Ball Paddock9194121Monitor & MaintainGipson Street Reserve9200921Monitor & MaintainBooyan Reserve9194821Monitor & MaintainSooyan Reserve9196522Monitor & MaintainGumtree Reserve10049224Monitor & MaintainGumtree Reserve11049224Monitor & MaintainYan Yean Road Environment Reserve9211724Monitor & MaintainYan Yean Road Environment Reserve9204227Monitor & MaintainMine Road Reserve9195327Monitor & MaintainMine Road Reserve9195227Monitor & MaintainMine Road Reserve9219630Conserve & RehabilitatePeppers Paddock9193130Conserve & RehabilitatePeppers Paddock9193130Conserve & RehabilitateReserve9191831Conserve & RehabilitatePeppers Paddock9193130Conserve & RehabilitateReserve9191831 <td>Diosma Road Reserve</td> <td>92020</td> <td>11</td> <td>Monitor</td>	Diosma Road Reserve	92020	11	Monitor
Dianella Court Reserve11420813MonitorTree Tops Reserve9210916MonitorDry Creek Drainage Reserve9216116MonitorWindy Mile Tree Reserve9205817MonitorHurstbridge Stock Pile Site9190819MonitorDanita Drive Reserve9192020MonitorLakeview Road Reserve9194220MonitorMcMahon Ball Paddock9194121Monitor & MaintainGipson Street Reserve9200921Monitor & MaintainSwipers Gully Reserve9194821Monitor & MaintainBooyan Reserve9190924Monitor & MaintainGumtree Reserve10049224Monitor & MaintainGumtree Reserve10049224Monitor & MaintainYan Yean Road Environment Reserve9211724Monitor & MaintainYan Yean Road Environment Reserve9195325Monitor & MaintainYan Yean Road Reserve9195327Monitor & MaintainMine Road Reserve9195227Monitor & MaintainMine Road Reserve9219630Conserve & RehabilitateFergusons Paddock 39191429Monitor & MaintainMine Road Reserve9219630Conserve & RehabilitateRepers Paddock9193130Conserve & RehabilitateRepres Paddock9191831Conserve & RehabilitateRepers Paddock9190931Conserve & RehabilitateRyans Re	Research Gully Reserve	92154	13	Monitor
Tree Tops Reserve9210916MonitorDry Creek Drainage Reserve9216116MonitorWindy Mile Tree Reserve9205817MonitorHurstbridge Stock Pile Site9190819MonitorDanita Drive Reserve9192020MonitorLakeview Road Reserve9194220MonitorMcMahon Ball Paddock9194121Monitor & MaintainGipson Street Reserve9200921Monitor & MaintainBooyan Reserve9194821Monitor & MaintainBooyan Reserve9196522Monitor & MaintainGumtree Reserve10049224Monitor & MaintainYan Yean Road Environment Reserve9211724Monitor & MaintainYan Yean Road Environment Reserve9204227Monitor & MaintainMeander Knowles Reserve9204227Monitor & MaintainMine Road Reserve9195327Monitor & MaintainMine Road Reserve9220128Monitor & MaintainMine Road Reserve9220128Monitor & MaintainMine Road Reserve9220127Monitor & MaintainMine Road Reserve9220128Monitor & MaintainMine Road Reserve9220128Monitor & MaintainMine Road Reserve9220128Monitor & MaintainMine Road Reserve9195227Monitor & MaintainMine Road Reserve9220128Monitor & MaintainSalters Rush Road Reserve	Research SEC Easement	91882	13	Monitor
Dry Creek Drainage Reserve9216116MonitorWindy Mile Tree Reserve9205817MonitorHurstbridge Stock Pile Site9190819MonitorDanita Drive Reserve9192020MonitorLakeview Road Reserve9194220MonitorMcMahon Ball Paddock9194121Monitor & MaintainGipson Street Reserve9200921Monitor & MaintainSwipers Gully Reserve9194821Monitor & MaintainBooyan Reserve9196522Monitor & Maintain5 Christian Road9190924Monitor & MaintainGumtree Reserve10049224Monitor & MaintainYan Yean Road Environment Reserve9211724Monitor & MaintainYan Yean Road Environment Reserve9204227Monitor & MaintainBrowns Lane Reserve9195327Monitor & MaintainMine Road Reserve9195227Monitor & MaintainMine Road Reserve9120128Monitor & MaintainMine Road Reserve9195327Monitor & MaintainMine Road Reserve9220128Monitor & MaintainMine Road Reserve9194527Monitor & MaintainMine Road Reserve9194728Monitor & MaintainMine Road Reserve9194728Monitor & MaintainIbree Reserve91915327Monitor & MaintainMine Road Reserve921728Monitor & MaintainIbree Reserve <td>Dianella Court Reserve</td> <td>114208</td> <td>13</td> <td>Monitor</td>	Dianella Court Reserve	114208	13	Monitor
Windy Mile Tree Reserve9205817MonitorHurstbridge Stock Pile Site9190819MonitorDanita Drive Reserve9192020MonitorLakeview Road Reserve9194220MonitorMcMahon Ball Paddock9194121Monitor & MaintainGipson Street Reserve9200921Monitor & MaintainSwipers Gully Reserve9194821Monitor & MaintainBooyan Reserve9196522Monitor & Maintain5 Christian Road9190924Monitor & MaintainGumtree Reserve10049224Monitor & MaintainYan Yean Road Environment Reserve9211724Monitor & Maintain240 Haley Gully Road9193525Monitor & MaintainBrowns Lane Reserve9192327Monitor & MaintainMine Road Reserve9195227Monitor & MaintainMine Road Reserve9195227Monitor & MaintainIong Gully Road Reserve9214728Monitor & MaintainIong Gully Road Reserve9214728Monitor & MaintainSalters Rush Road Reserve9219630Conserve & RehabilitatePeppers Paddock 39191429Monitor & MaintainMotschalls Reserve9196630Conserve & RehabilitatePeppers Paddock 39191831Conserve & RehabilitateNerraman reserve9190631Conserve & RehabilitateNillumbik Park9205631Conserve & Rehabilitat	Tree Tops Reserve	92109	16	Monitor
Hurstbridge Stock Pile Site9190819MonitorDanita Drive Reserve9192020MonitorLakeview Road Reserve9194220MonitorMcMahon Ball Paddock9194121Monitor & MaintainGipson Street Reserve9200921Monitor & MaintainSwipers Gully Reserve9194821Monitor & MaintainBooyan Reserve9196522Monitor & MaintainGumtree Reserve10049224Monitor & MaintainGumtree Reserve10049224Monitor & MaintainYan Yean Road Environment Reserve9211724Monitor & Maintain240 Haley Gully Road9193525Monitor & MaintainBrowns Lane Reserve9204227Monitor & MaintainMine Road Reserve9195227Monitor & MaintainMine Road Reserve9195227Monitor & MaintainMine Road Reserve9214728Monitor & MaintainIong Gully Road Reserve9214728Monitor & MaintainSalters Rush Road Reserve9214728Monitor & MaintainFergusons Paddock 39191429Monitor & MaintainMotschalls Reserve9219630Conserve & RehabilitatePeppers Paddock9191831Conserve & RehabilitateRyans Reserve9196630Conserve & RehabilitateNurrays Wetland921431Conserve & RehabilitateNurrays Wetland921431Conserve & Rehabilitate<	Dry Creek Drainage Reserve	92161	16	Monitor
Danita Drive Reserve9192020MonitorLakeview Road Reserve9194220MonitorMcMahon Ball Paddock9194121Monitor & MaintainGipson Street Reserve9200921Monitor & MaintainSwipers Gully Reserve9194821Monitor & MaintainBooyan Reserve9196522Monitor & Maintain5 Christian Road9190924Monitor & Maintain6 Gumtree Reserve10049224Monitor & Maintain7 Yan Yean Road Environment Reserve9211724Monitor & Maintain7 Yan Yean Road Environment Reserve9193525Monitor & Maintain8 Grows Lane Reserve9193527Monitor & MaintainMeander Knowles Reserve9195227Monitor & MaintainMine Road Reserve9195227Monitor & MaintainMine Road Reserve9220128Monitor & MaintainI Ing Gully Road Reserve9220128Monitor & MaintainMine Road Reserve9220128Monitor & MaintainI Long Gully Road Reserve9214728Monitor & MaintainMotschalls Reserve9219630Conserve & RehabilitatePeppers Paddock 39191429Monitor & MaintainMotschalls Reserve9196630Conserve & RehabilitateRyans Reserve9190631Conserve & RehabilitateNyan Seserve9190031Conserve & RehabilitateRyans Reserve9190031Con	Windy Mile Tree Reserve	92058	17	Monitor
Lakeview Road Reserve9194220MonitorMcMahon Ball Paddock9194121Monitor & MaintainGipson Street Reserve9200921Monitor & MaintainSwipers Gully Reserve9194821Monitor & MaintainBooyan Reserve9196522Monitor & Maintain5 Christian Road9190924Monitor & MaintainGumtree Reserve10049224Monitor & MaintainYan Yean Road Environment Reserve9211724Monitor & Maintain240 Haley Gully Road9193525Monitor & MaintainBrowns Lane Reserve9204227Monitor & MaintainMine Road Reserve9204227Monitor & MaintainMine Road Reserve9195327Monitor & MaintainMine Road Tree Reserve9195227Monitor & MaintainIong Gully Road Reserve9220128Monitor & MaintainSalters Rush Road Reserve9214728Monitor & MaintainFergusons Paddock 39191429Monitor & MaintainMotschalls Reserve9219630Conserve & RehabilitateRyans Reserve9191831Conserve & RehabilitateRyans Reserve9190031Conserve & RehabilitateNurrays Wetland9213431Conserve & RehabilitateNillumbik Park9205631Conserve & RehabilitateFergusons Paddock 19190031Conserve & Rehabilitate	Hurstbridge Stock Pile Site	91908	19	Monitor
McMahon Ball Paddock9194121Monitor & MaintainGipson Street Reserve9200921Monitor & MaintainSwipers Gully Reserve9194821Monitor & MaintainBooyan Reserve9196522Monitor & Maintain5 Christian Road9190924Monitor & MaintainGumtree Reserve10049224Monitor & MaintainYan Yean Road Environment Reserve9211724Monitor & Maintain240 Haley Gully Road9193525Monitor & MaintainBrowns Lane Reserve9124227Monitor & MaintainMender Knowles Reserve9204227Monitor & MaintainMine Road Reserve9195327Monitor & MaintainMine Road Reserve9195227Monitor & MaintainIong Gully Road Reserve9220128Monitor & MaintainSalters Rush Road Reserve9214728Monitor & MaintainFergusons Paddock 39191429Monitor & MaintainMotschalls Reserve9219630Conserve & RehabilitateRyans Reserve9196630Conserve & RehabilitateRyans Reserve9191831Conserve & RehabilitateNurrays Wetland9213431Conserve & RehabilitateNurrays Wetland9213431Conserve & RehabilitateNillumbik Park9205631Conserve & RehabilitateFergusons Paddock 19191032Conserve & Rehabilitate	Danita Drive Reserve	91920	20	Monitor
Gipson Street Reserve9200921Monitor & MaintainSwipers Gully Reserve9194821Monitor & MaintainBooyan Reserve9196522Monitor & Maintain5 Christian Road9190924Monitor & MaintainGumtree Reserve10049224Monitor & MaintainYan Yean Road Environment Reserve9211724Monitor & Maintain240 Haley Gully Road9193525Monitor & MaintainBrowns Lane Reserve11422527Monitor & MaintainMeander Knowles Reserve9204227Monitor & MaintainMine Road Reserve9195327Monitor & MaintainMine Road Reserve9195227Monitor & MaintainSalters Rush Road Reserve9220128Monitor & MaintainFergusons Paddock 39191429Monitor & MaintainMotschalls Reserve9219630Conserve & RehabilitatePeppers Paddock9193130Conserve & RehabilitateRyans Reserve9191831Conserve & RehabilitateNurrays Wetland9213431Conserve & RehabilitateNurlays Wetland9213431 <t< td=""><td>Lakeview Road Reserve</td><td>91942</td><td>20</td><td>Monitor</td></t<>	Lakeview Road Reserve	91942	20	Monitor
Swipers Gully Reserve9194821Monitor & MaintainBooyan Reserve9196522Monitor & Maintain5 Christian Road9190924Monitor & MaintainGumtree Reserve10049224Monitor & MaintainYan Yean Road Environment Reserve9211724Monitor & Maintain240 Haley Gully Road9193525Monitor & MaintainBrowns Lane Reserve11422527Monitor & MaintainMeander Knowles Reserve9204227Monitor & MaintainMine Road Reserve9195327Monitor & MaintainMine Road Reserve9195227Monitor & MaintainIsters Rush Road Reserve9220128Monitor & MaintainSalters Rush Road Reserve9214728Monitor & MaintainMotschalls Reserve9219630Conserve & RehabilitatePeppers Paddock 39191429Monitor & MaintainMotschalls Reserve9193630Conserve & RehabilitateRyans Reserve9191831Conserve & RehabilitateMurrays Wetland9213431Conserve & RehabilitateNerraman reserve9190031Conserve & RehabilitateNillumbik Park9205631Conserve & RehabilitateFergusons Paddock 19191132Conserve & Rehabilitate	McMahon Ball Paddock	91941	21	Monitor & Maintain
Booyan Reserve9196522Monitor & Maintain5 Christian Road9190924Monitor & MaintainGumtree Reserve10049224Monitor & MaintainYan Yean Road Environment Reserve9211724Monitor & Maintain240 Haley Gully Road9193525Monitor & MaintainBrowns Lane Reserve11422527Monitor & MaintainMeander Knowles Reserve9204227Monitor & MaintainMine Road Reserve9195327Monitor & MaintainMine Road Reserve9195227Monitor & MaintainIong Gully Road Reserve9220128Monitor & MaintainSalters Rush Road Reserve9214728Monitor & MaintainMotschalls Reserve9219630Conserve & RehabilitatePeppers Paddock 39193130Conserve & RehabilitateRyans Reserve9191831Conserve & RehabilitateMurrays Wetland9213431Conserve & RehabilitateNillumbik Park9205631Conserve & RehabilitateSt Andrew Market Site9190631Conserve & RehabilitateFergusons Paddock 19191132Conserve & Rehabilitate	Gipson Street Reserve	92009	21	Monitor & Maintain
5 Christian Road9190924Monitor & MaintainGumtree Reserve10049224Monitor & MaintainYan Yean Road Environment Reserve9211724Monitor & Maintain240 Haley Gully Road9193525Monitor & MaintainBrowns Lane Reserve11422527Monitor & MaintainMeander Knowles Reserve9204227Monitor & MaintainMine Road Reserve9195327Monitor & MaintainMine Road Tree Reserve9195227Monitor & MaintainLong Gully Road Reserve9220128Monitor & MaintainSalters Rush Road Reserve9214728Monitor & MaintainFergusons Paddock 39191429Monitor & MaintainMotschalls Reserve9219630Conserve & RehabilitatePeppers Paddock9193130Conserve & RehabilitateRyans Reserve9194831Conserve & RehabilitateMurrays Wetland9213431Conserve & RehabilitateNurrays Wetland9213431Conserve & RehabilitateNillumbik Park9205631Conserve & RehabilitateSt Andrew Market Site9190631Conserve & RehabilitateFergusons Paddock 19191132Conserve & Rehabilitate	Swipers Gully Reserve	91948	21	Monitor & Maintain
Gumtree Reserve10049224Monitor & MaintainYan Yean Road Environment Reserve9211724Monitor & Maintain240 Haley Gully Road9193525Monitor & MaintainBrowns Lane Reserve11422527Monitor & MaintainMeander Knowles Reserve9204227Monitor & MaintainMine Road Reserve9195327Monitor & MaintainMine Road Reserve9195227Monitor & MaintainMine Road Tree Reserve9204228Monitor & MaintainLong Gully Road Reserve9220128Monitor & MaintainSalters Rush Road Reserve9214728Monitor & MaintainFergusons Paddock 39191429Monitor & MaintainMotschalls Reserve9219630Conserve & RehabilitatePeppers Paddock9193130Conserve & RehabilitateRyans Reserve9191831Conserve & RehabilitateMurrays Wetland9213431Conserve & RehabilitateNerraman reserve9190031Conserve & RehabilitateNillumbik Park9205631Conserve & RehabilitateSt Andrew Market Site9190631Conserve & RehabilitateFergusons Paddock 19191132Conserve & Rehabilitate	Booyan Reserve	91965	22	Monitor & Maintain
Yan Yean Road Environment Reserve9211724Monitor & Maintain240 Haley Gully Road9193525Monitor & MaintainBrowns Lane Reserve11422527Monitor & MaintainMeander Knowles Reserve9204227Monitor & MaintainMine Road Reserve9195327Monitor & MaintainMine Road Tree Reserve9195227Monitor & MaintainLong Gully Road Reserve9220128Monitor & MaintainSalters Rush Road Reserve9214728Monitor & MaintainFergusons Paddock 39191429Monitor & MaintainMotschalls Reserve9219630Conserve & RehabilitatePeppers Paddock9193130Conserve & RehabilitateRyans Reserve9196630Conserve & RehabilitateMurrays Wetland9213431Conserve & RehabilitateNerraman reserve9190031Conserve & RehabilitateNillumbik Park9205631Conserve & RehabilitateSt Andrew Market Site9190631Conserve & RehabilitateFergusons Paddock 19191132Conserve & Rehabilitate	5 Christian Road	91909	24	Monitor & Maintain
240 Haley Gully Road9193525Monitor & MaintainBrowns Lane Reserve11422527Monitor & MaintainMeander Knowles Reserve9204227Monitor & MaintainMine Road Reserve9195327Monitor & MaintainMine Road Tree Reserve9195227Monitor & MaintainLong Gully Road Reserve9220128Monitor & MaintainSalters Rush Road Reserve9214728Monitor & MaintainFergusons Paddock 39191429Monitor & MaintainMotschalls Reserve9219630Conserve & RehabilitatePeppers Paddock9193130Conserve & RehabilitateRyans Reserve9196630Conserve & RehabilitateMurrays Wetland9213431Conserve & RehabilitateNillumbik Park9205631Conserve & RehabilitateSt Andrew Market Site9190631Conserve & RehabilitateFergusons Paddock 19191132Conserve & Rehabilitate	Gumtree Reserve	100492	24	Monitor & Maintain
Browns Lane Reserve11422527Monitor & MaintainMeander Knowles Reserve9204227Monitor & MaintainMine Road Reserve9195327Monitor & MaintainMine Road Tree Reserve9195227Monitor & MaintainLong Gully Road Reserve9220128Monitor & MaintainSalters Rush Road Reserve9214728Monitor & MaintainFergusons Paddock 39191429Monitor & MaintainMotschalls Reserve9219630Conserve & RehabilitatePeppers Paddock9193130Conserve & RehabilitateRyans Reserve9196630Conserve & RehabilitateMurrays Wetland9213431Conserve & RehabilitateNerraman reserve9190031Conserve & RehabilitateNillumbik Park9205631Conserve & RehabilitateFergusons Paddock 19191132Conserve & Rehabilitate	Yan Yean Road Environment Reserve	92117	24	Monitor & Maintain
Meander Knowles Reserve9204227Monitor & MaintainMine Road Reserve9195327Monitor & MaintainMine Road Tree Reserve9195227Monitor & MaintainLong Gully Road Reserve9220128Monitor & MaintainSalters Rush Road Reserve9214728Monitor & MaintainFergusons Paddock 39191429Monitor & MaintainMotschalls Reserve9219630Conserve & RehabilitatePeppers Paddock9193130Conserve & RehabilitateRyans Reserve9196630Conserve & RehabilitateMurrays Wetland9213431Conserve & RehabilitateNerraman reserve9190031Conserve & RehabilitateNillumbik Park9205631Conserve & RehabilitateFergusons Paddock 19191132Conserve & Rehabilitate	240 Haley Gully Road	91935	25	Monitor & Maintain
Mine Road Reserve9195327Monitor & MaintainMine Road Tree Reserve9195227Monitor & MaintainLong Gully Road Reserve9220128Monitor & MaintainSalters Rush Road Reserve9214728Monitor & MaintainFergusons Paddock 39191429Monitor & MaintainMotschalls Reserve9219630Conserve & RehabilitatePeppers Paddock9193130Conserve & RehabilitateRyans Reserve9196630Conserve & RehabilitateMurrays Wetland9213431Conserve & RehabilitateNerraman reserve9190031Conserve & RehabilitateNillumbik Park9205631Conserve & RehabilitateSt Andrew Market Site9190631Conserve & RehabilitateFergusons Paddock 19191132Conserve & Rehabilitate	Browns Lane Reserve	114225	27	Monitor & Maintain
Mine Road Tree Reserve9195227Monitor & MaintainLong Gully Road Reserve9220128Monitor & MaintainSalters Rush Road Reserve9214728Monitor & MaintainFergusons Paddock 39191429Monitor & MaintainMotschalls Reserve9219630Conserve & RehabilitatePeppers Paddock9193130Conserve & RehabilitateRyans Reserve9196630Conserve & RehabilitateCrest Reserve9191831Conserve & RehabilitateMurrays Wetland9213431Conserve & RehabilitateNerraman reserve9190031Conserve & RehabilitateNillumbik Park9205631Conserve & RehabilitateSt Andrew Market Site9190132Conserve & Rehabilitate	Meander Knowles Reserve	92042	27	Monitor & Maintain
Long Gully Road Reserve9220128Monitor & MaintainSalters Rush Road Reserve9214728Monitor & MaintainFergusons Paddock 39191429Monitor & MaintainMotschalls Reserve9219630Conserve & RehabilitatePeppers Paddock9193130Conserve & RehabilitateRyans Reserve9196630Conserve & RehabilitateCrest Reserve9191831Conserve & RehabilitateMurrays Wetland9213431Conserve & RehabilitateNerraman reserve9190031Conserve & RehabilitateNillumbik Park9205631Conserve & RehabilitateSt Andrew Market Site9190631Conserve & RehabilitateFergusons Paddock 19191132Conserve & Rehabilitate	Mine Road Reserve	91953	27	Monitor & Maintain
Salters Rush Road Reserve9214728Monitor & MaintainFergusons Paddock 39191429Monitor & MaintainMotschalls Reserve9219630Conserve & RehabilitatePeppers Paddock9193130Conserve & RehabilitateRyans Reserve9196630Conserve & RehabilitateCrest Reserve9191831Conserve & RehabilitateMurrays Wetland9213431Conserve & RehabilitateNerraman reserve9190031Conserve & RehabilitateNillumbik Park9205631Conserve & RehabilitateSt Andrew Market Site9190132Conserve & Rehabilitate	Mine Road Tree Reserve	91952	27	Monitor & Maintain
Fergusons Paddock 39191429Monitor & MaintainMotschalls Reserve9219630Conserve & RehabilitatePeppers Paddock9193130Conserve & RehabilitateRyans Reserve9196630Conserve & RehabilitateCrest Reserve9191831Conserve & RehabilitateMurrays Wetland9213431Conserve & RehabilitateNerraman reserve9190031Conserve & RehabilitateNillumbik Park9205631Conserve & RehabilitateSt Andrew Market Site9190631Conserve & RehabilitateFergusons Paddock 19191132Conserve & Rehabilitate	Long Gully Road Reserve	92201	28	Monitor & Maintain
Notschalls Reserve9219630Conserve & RehabilitatePeppers Paddock9193130Conserve & RehabilitateRyans Reserve9196630Conserve & RehabilitateCrest Reserve9191831Conserve & RehabilitateMurrays Wetland9213431Conserve & RehabilitateNerraman reserve9190031Conserve & RehabilitateNillumbik Park9205631Conserve & RehabilitateSt Andrew Market Site9190631Conserve & RehabilitateFergusons Paddock 19191132Conserve & Rehabilitate	Salters Rush Road Reserve	92147	28	Monitor & Maintain
Peppers Paddock9193130Conserve & RehabilitateRyans Reserve9196630Conserve & RehabilitateCrest Reserve9191831Conserve & RehabilitateMurrays Wetland9213431Conserve & RehabilitateNerraman reserve9190031Conserve & RehabilitateNillumbik Park9205631Conserve & RehabilitateSt Andrew Market Site9190631Conserve & RehabilitateFergusons Paddock 19191132Conserve & Rehabilitate	Fergusons Paddock 3	91914	29	Monitor & Maintain
Ryans Reserve9196630Conserve & RehabilitateCrest Reserve9191831Conserve & RehabilitateMurrays Wetland9213431Conserve & RehabilitateNerraman reserve9190031Conserve & RehabilitateNillumbik Park9205631Conserve & RehabilitateSt Andrew Market Site9190631Conserve & RehabilitateFergusons Paddock 19191132Conserve & Rehabilitate	Motschalls Reserve	92196	30	Conserve & Rehabilitate
Crest Reserve9191831Conserve & RehabilitateMurrays Wetland9213431Conserve & RehabilitateNerraman reserve9190031Conserve & RehabilitateNillumbik Park9205631Conserve & RehabilitateSt Andrew Market Site9190631Conserve & RehabilitateFergusons Paddock 19191132Conserve & Rehabilitate	Peppers Paddock	91931	30	Conserve & Rehabilitate
Murrays Wetland9213431Conserve & RehabilitateNerraman reserve9190031Conserve & RehabilitateNillumbik Park9205631Conserve & RehabilitateSt Andrew Market Site9190631Conserve & RehabilitateFergusons Paddock 19191132Conserve & Rehabilitate	Ryans Reserve	91966	30	Conserve & Rehabilitate
Nerraman reserve9190031Conserve & RehabilitateNillumbik Park9205631Conserve & RehabilitateSt Andrew Market Site9190631Conserve & RehabilitateFergusons Paddock 19191132Conserve & Rehabilitate	Crest Reserve	91918	31	Conserve & Rehabilitate
Nillumbik Park9205631Conserve & RehabilitateSt Andrew Market Site9190631Conserve & RehabilitateFergusons Paddock 19191132Conserve & Rehabilitate	Murrays Wetland	92134	31	Conserve & Rehabilitate
St Andrew Market Site9190631Conserve & RehabilitateFergusons Paddock 19191132Conserve & Rehabilitate	Nerraman reserve	91900	31	Conserve & Rehabilitate
Fergusons Paddock 19191132Conserve & Rehabilitate	Nillumbik Park	92056	31	Conserve & Rehabilitate
	St Andrew Market Site	91906	31	Conserve & Rehabilitate
	Fergusons Paddock 1	91911	32	Conserve & Rehabilitate
		100489	32	Conserve & Rehabilitate



120 Bourchiers Lane	91905	33	Conserve & Rehabilitate
David Hockney Environmental Reserve	92142	33	Conserve & Rehabilitate
Nillumbik Reserve (Riparian Area)	92008	33	Conserve & Rehabilitate
Moor-rul Reconciliation Grasslands	91924	33	Conserve & Rehabilitate
Yarramie Reserve	91963	34	Conserve & Rehabilitate
Arthurs Creek Reserve	91939	35	Conserve & Rehabilitate
Research Park	91949	35	Conserve & Rehabilitate
Fergusons Paddock 4	91910	36	Conserve & Rehabilitate
Jack Bassett Reserve	92121	36	Conserve & Rehabilitate
Panton Hills Bush Reserve	92197	36	Conserve & Rehabilitate
Fergusons Paddock 2 (Riparian Area)	91913	37	Conserve & Rehabilitate
Laurel Hill Reserve	91975	37	Conserve & Rehabilitate
St Andrew Market Site	92170	37	Conserve & Rehabilitate
The Island	100488	37	Conserve & Rehabilitate
Woodridge Linear Reserve ECB	91888	37	Conserve & Rehabilitate
Wild Cherry Reserve	91895	38	Conserve & Rehabilitate
Ben Friley Reserve (Riparian Area)	91929	39	Conserve & Enhance
Griffith Park	92150	39	Conserve & Enhance
Lenister Farm ^{EGW}	92166	39	Conserve & Enhance
Wingrove Park EGW	92169	39	Conserve & Enhance
Barak Bushland EGW	92082	40	Conserve & Enhance
Panton Hill Bushland Reserves- Boomers 1	92194	40	Conserve & Enhance
Watkins Street Reserve 1	91977	40	Conserve & Enhance
Plenty River Walk	92148	40	Conserve & Enhance
Wurran Reserve PHBRS	92202	41	Conserve & Enhance
Bradleys Lane Environment Reserve	92141	41	Conserve & Enhance
Lenister Farm Wetlands	92167	41	Conserve & Enhance
Osborne Road Reserve	91954	41	Conserve & Enhance
Pigeon Bank Reserve	91956	41	Conserve & Enhance
Heard Avenue Reserve	91973	42	Conserve & Enhance
Lenister Farm	92163	42	Conserve & Enhance
Challenger Street Reserve	91976	43	Conserve & Enhance
Eltham Lower Park EGW	92165	43	Conserve & Enhance
Hohnes Hill Reserve ECB/ EGW	92168	43	Conserve & Enhance
Ironbark Road Reserve	114224	43	Conserve & Enhance
Kalbar Environmental Reserve	91960	43	Conserve & Enhance
Yanggai East Reserve PHBRS	92199	43	Conserve & Enhance
Bell Street Reserve (Riparian Area) EGW	213130	43	Conserve & Enhance
Meruka Reserve	91898	44	Conserve & Enhance
Pitt Street Environmental Reserve ECB	92090	44	Conserve & Enhance



Pretty Hill Reserve	91927	44	Conserve & Enhance
Yarra Valley Water ECB Reserve ECB	100486	45	Conserve & Connect
Gawa Reserve PHBRS	92204	46	Conserve & Connect
Eastern ECB Reserve ECB	91881	47	Conserve & Connect
Western ECB Reserve ECB	92024	48	Conserve & Connect
Temple Ridge Reserve	91930	49	Conserve & Connect
Wimbi Reserve PHBRS	92200	49	Conserve & Connect
The Chase Reserve	91907	50	Conserve & Connect
Yanggai Reserve PHBRS	92198	52	Conserve & Connect
Professors Hill Reserve	91921	53	Conserve & Connect
Yirrip Reserve PHBRS	92203	55	Conserve & Connect
Bunjil Reserve PHBRS	92193	57	Conserve & Connect
Bulwidj Reserve PHBRS	92195	59	Conserve & Connect

Reserve Groupings ^{ECB} Eltham Copper Butterfly Reserves ^{PHBRS} Panton Hill Bushland Reserves System ^{EGW} Eltham Gateway



Appendix F - Friends Groups in Nillumbik

- Friends of the Panton Hill Bushland Reserve System
- Friends of Gawa Reserve
- Meander Knowles Friends
- Friends of Watery Gully
- Friends of Karingal Yalloc
- Friends of McMahon Ball Paddock
- Friends of Barak Bushland
- Friends of Eltham Copper Butterfly
- Friends of Yarramie Reserve
- Friends of the Diamond Creek, Eltham Lower Park
- Friends of Woodridge Linear Reserve
- Friends of Moor-rul Reconciliation Grasslands
- Friends of Diamond Creek Hurstbridge
- Friends of Darrabi Gardens
- Friends of Swipers Gully
- Montmorency Field Naturalists
- Friends and Relations of Queenstown Cemetery
- Panton Hill Bushland Reserves System User Group
- Friends of Bell Street Reserve NEW
- Friends of Challenger Street Wetland NEW
- Friends of Plenty River NEW

